

ENTITY CONTRACT FOR CIVIC CENTER BLVD @ VALHI BLVD TERREBONNE PARISH



Submitted to: Louisiana Department of Transportation and Development

Submitted by: Royal Engineers and Consultants, LLC July 13, 2023



Department of Transportation and Development Consultant Contract Services Administrator 1201 Capitol Access Road, Room 405-E Baton Rouge, LA 70802-4438

CONTRACT NO. 4400027210
STATE PROJECT NO. H.012859.5
FEDERAL AID PROJECT NO. H012859
ENTITY CONTRACT FOR CIVIC CENTER BLVD @ VALHI BLVD
TERREBONNE PARISH



Dear Consultant Selection Committee,

Royal Engineers and Consultants, L.L.C. (Royal) respectfully requests your review and consideration of the enclosed proposal prepared in response to the Department's advertisement for Engineering and Related Services constructing a roundabout at the intersection of Civic Center Boulevard and Valhi Boulevard, in Houma, Louisiana. Since 2005, Royal has delivered multi-discipline professional engineering, construction and program management, and resident inspection services for industry, government, and the private sector across the Gulf Coast and is fully licensed, bonded, and insured to do so. Additionally, Royal has provided construction engineering and inspection for complex roadway programs across Louisiana, totaling more than \$500 million.

With offices in Baton Rouge, New Orleans, and Lafayette, staffed with specialists in roadway design and construction, the Royal Team is positioned to mobilize immediately and perform the requested services within the parameters established. We have strategically partnered with Neel-Schaffer for added resources and depth. Several members included in this proposal have a successful history of working together to deliver roadway projects. Royal has also procured DBE firm The Beta Group Engineering and Construction Services, LLC to provide geotechnical services as needed. Through our carefully selected team of professionals, we are committed to providing the Department and Terrebonne Parish the full suite of construction engineering and inspection services required and confident we will surpass expectations. Our proposed team meets or exceeds the specified minimum requirements and is organized to meet the needed services described in Attachment A of the advertisement. The Royal Team's statement of

qualifications contained herein is submitted in direct response to the referenced advertisement. It highlights our relevant experience and expertise and articulates our unique capabilities to perform needed services in a timely and professional manner within budget.

Royal has a long history of service in Terrebonne Parish, including project management, construction management and administrative support for the Parish's Hurricane Ike recovery program.

We appreciate the opportunity to respond and look forward to working with the DOTD and Terrebonne Parish. Please direct communication related to the advertisement to our Primary Point of Contact, Michael Pugh, by phone at (504) 283-9400 or via email at mpugh@royalengineering.net.



Sincerely,

Michael Pugh, P.E., President

Royal Engineers and Consultants, LLC



DOTD FORM: 24-102

PROPOSAL TO PROVIDE CONSULTANT SERVICES

(Revised January 1, 2023)

Prime consultant shall complete the DOTD Form 24-102 without altering the Form's text; however, the instruction and/or guidance for Sections 12 through 23 can be removed but do not remove Section title and number.

ANY CONSULTANT FAILING TO SUBMIT ANY OF THE INFORMATION REQUIRED ON THE DOTD FORM 24-102, OR PROVIDING INACCURATE INFORMATION ON THE DOTD FORM 24-102, MAY BE CONSIDERED NON-RESPONSIVE.

1.	Contract Name as shown in the advertisement	ENTITY CONTRACT FOR CIVIC CENTER BLVD @ VALHI BLVD TERREBONNE PARISH
2.	Contract Number(s) as shown in the advertisement	4400027210
3.	State Project Number(s), if shown in the advertisement	H.012859.5
4.	Prime consultant name (name must match as registered with the Louisiana Secretary of State where such registration is required by law)	Royal Engineers and Consultants, L.L.C.
5.	Prime consultant license number (as registered with the Louisiana Professional Engineering and Land Surveying Board (LAPELS) if registration is required under Louisiana law)	EF.0003328
6.	Prime consultant mailing address	1501 Religious Street New Orleans, LA 70130
7.	Prime consultant physical address (existing or to be established, if location is used as an evaluation criteria)	1501 Religious Street New Orleans, LA 70130
8.	Name, title, phone number, and email address of prime consultant's contract point of contact	Michael Pugh, P.E., President 504-283-9400 mpugh@royalengineering.net
9.	Name, title, phone number, and email address of the official with signing authority for this proposal	Michael Pugh, P.E., President 504-283-9400 mpugh@royalengineering.net



Prime consultant should enter the firm name in the footer at the bottom of this page. (It will carry over to subsequent pages.)

10. This is to certify that all information contained herein is accurate and true, and that the team presently has sufficient staff to perform these services within the designated time frame. By submitting this proposal, proposer certifies that it is not engaged in a boycott of Israel and it will, for the duration of its contract obligations, refrain from a boycott of Israel. Proposer also certifies and agrees that the following information is correct: In preparing its response, the proposer has considered all proposals submitted from qualified, potential subcontractors and suppliers, and has not, in the solicitation, selection, or commercial treatment of any subcontractor or supplier, refused to transact or terminated business activities, or taken other actions intended to limit commercial relations, with a person or entity that is engaging in commercial transactions in Israel or Israeli-controlled territories, with the specific intent to accomplish a boycott or divestment of Israel. The proposer also has not retaliated against any person or other entity for reporting such refusal, termination, or commercially limiting actions. DOTD reserves the right to reject the response of the bidder or proposer if this certification is subsequently determined to be false, and to terminate any contract awarded based on such a false response.

Signature above shall be the same person listed in Section 9:

Date: July 13, 2023

11. If a Disadvantaged Business Enterprise (DBE) goal has been set for this advertisement, indicate which firm(s) will be used to meet the DBE goal and each firm(s)' percentage.

irm(s): Firm(s)' %:

The Beta Group Engineering & Construction Services, L.L.C.

<mark>5%</mark>

12. Past Performance Evaluation Discipline Table:

As indicated in the advertisement, insert the completed table here. The percentages for the prime and sub-consultants must total 100% for each past performance evaluation discipline, as well as the overall total percent of the contract.

The **only** past performance evaluation disciplines to be used are: Road, Bridge, Traffic, CE&I/OV, Geotech, Survey, Environmental, Data Collection, Planning, Right-of-Way, CPM, ITS, Appraiser and Other (please specify).

Past Performance Evaluation Discipline(s)	% of Overall Contract	Royal	Neel-Schaffer	Batture	The Beta Grp	Each Discipline must total to 100%	
Road	80%	90%	10%	0%	0%	100%	
Geotech	5%	0%	0%	0%	100%	100%	
Survey	15%	0%	0%	100%	0%	100%	
Identify the percentage of work for the overall contract to be performed by the prime consultant and each sub-consultant.							
Percent of Contract	100%	72%	8%	15%	5%	100%	



13. Firm Size:

For all firms that are part of this team, indicate the approximate number of personnel to be committed to this contract, by DOTD Job Classification and the total number of personnel within the firm that could provide support, if needed. If a specialized job classification is required and not included on the DOTD job classification list, specify "Other (please specify)" and include the classification title inside the parentheses.

The DOTD Job Classification(s) to be used can be found at the following link:

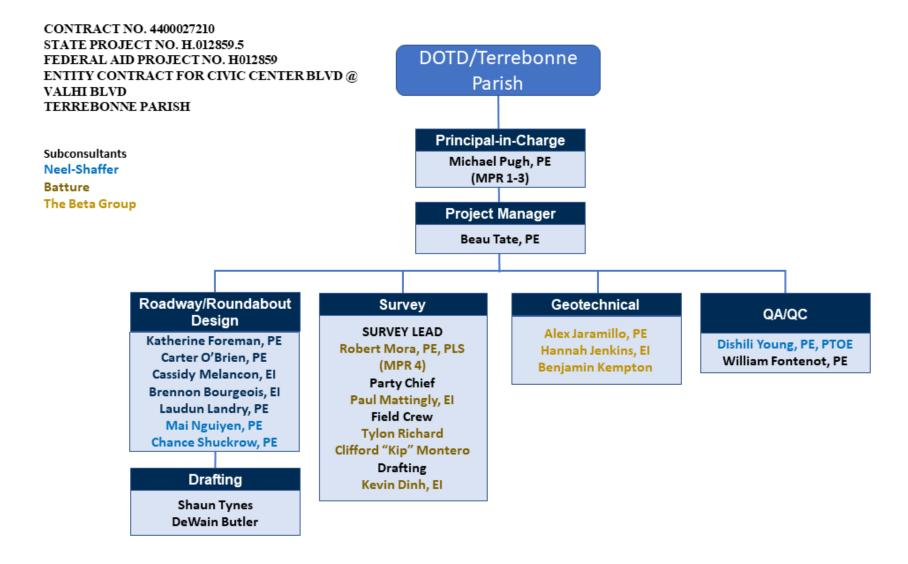
http://wwwsp.dotd.la.gov/Inside LaDOTD/Divisions/Engineering/CCS/Job Qualification/Job%20Classifications%20with%20Descriptions.pdf

Firm name	DOTD Job Classification	Number of personnel committed to this contract	Total number of personnel available in this DOTD Job Classification (if needed)
Royal Engineers and Consultants, LLC	Principal	1	4
	Engineer	3	5
	Engineer Intern	2	4
	Supervisor - Engineer	2	2
	Drafter	2	3
Neel-Schaffer, Inc	Engineer	3	3
	Supervisor – Engineer	1	1
	Engineer Intern	1	1
Batture, LLC	Surveyor	1	1
	Party Chief	2	2
	Cad Operator	1	2
	Engineer Intern	1	2
The Beta Group	Inspector	1	1
	Technician	2	25
	Engineers	2	2

(Add rows as needed)



14. Organizational Chart:





15. Minimum Personnel Requirements:

Use the table below to identify both prime consultant and sub-consultant staff designated to work on this contract meeting the Minimum Personnel Requirements (MPRs) specified in the advertisement. Ensure the résumé reflects the required experience stated in the MPR. Make sure the P.E. discipline is also listed (highlighted in table) that is meeting the MPR; e.g. professional civil engineer should show the discipline of the license as civil if meeting that MPR.

MPR No. Do not insert wording from ad	Personnel being used to meet the MPR (Individual(s) may not satisfy more than one MPR unless specifically allowed by Attachment B of the advertisement)	Firm employed by	Type of license and discipline meeting MPR/certification & number (Ex: PE # - Civil)	State of license	License / certification expiration date
1	Michael Pugh, PE	Royal	PE Civil 30911	LA	3-31-2024
2	Michael Pugh, PE	Royal	PE Civil 30911	LA	3-31-2024
3	Michael Pugh, PE	Royal	PE Civil 30911	LA	3-31-2024
4	Robert Mora, PE, PLS	Batture	PLS / 5042	LA	9-30-2024

(Add rows as needed)



16. Staff Experience:

	Firm employed by: Royal Engineers and Consultants							
	chael Pugh, PE		Years of relevant	experience with this employer	17			
Title Prir	ncipal-in-Charge		Years of relevant	experience with other employer(s)	11			
Degree(s) / Year	Degree(s) / Years / Specialization			ering				
Active registrati	on number / state / expira	tion date	0911 / LA / 3-31-2024					
Year registered	2003	Discipline	rofessional Engineer, C	Civil				
Contract role(s)	/ brief description of response	onsibilities	rincipal, MPR 1-3					
Experience date (mm/yy–mm/yy			• •	tract; <i>i.e.</i> , "designed drainage", "des experience specified in the applicable				
28 years of experience	systems. He managed t	he St. Bernard Pa	sh Roadway Restoration	plans and the construction management Program which has included the design, k 60M. He is a Registered Professional Eng	oidding, and construction			
06/18 - 06/19	New Orleans DPW Coo Principal in Charge of te contractors in five (5) m utility repair and replac associated infrastructur including serving as prin	perative Agreeme am contracted to naintenance zone ement (water, see, with a month notipal engineer a on and inspection	nt – New Orleans, LA provide construction man performing repair and reer & drainage), sidewalks total of 30-35 sites per not assignment of senior province is always on-site, lear	rvices for Sewerage and Water Board of nagement and inspection services for annestoration of pavement and associated in s, ADA-Compliant Ramps, as well as replanaintenance zone. Responsibilities includoject manager, lead project manager, schad and associated inspectors, project engi	nual maintenance ofrastructure, including ocement and repair to ed team mobilization, neduler, lead technician to			
resident inspection services for the City restoration of parish concrete and asph water) that suffered damage during Hu contract by DPW and overseen by Roya		racted by the Departmen New Orleans Roadway F roadways and associate cane Katrina. Constructio Royal is providing all cons	ection – New Orleans, LA nt of Public Works (DPW) to provide const Restoration Program CM and Inspection. d infrastructure (i.e., sidewalks, driveway on services are being performed by multip struction management, data managemen esident inspection, and closeout services.	This project includes vs, drainage, sewer, and ble contractors under				
02/15 - Ongoing	St. Bernard Parish Gove Principal Engineer on tea administration, resident included project governa	rnment Pre-Cast am contracted fo inspection, tech ance, subject ma	on-Span Canal Crossings civil engineering, design, cal/engineering project cl	Engineering and CM Services – St. Berna surveying, geotechnical, field layout, bidd lose-out, construction management (CM) a, and team mobilization for the replacen	ding, construction) services. Responsibilities			



03/17 - 05/19	Lafayette Regional Airport, Taxiway F Phase III Enabling Project – Lafayette, LA Civil Engineering Subject Matter Expert on team providing construction management services for the Taxiway Foxtrot Phase III construction project located at the Lafayette Regional Airport which includes the creation of a parallel taxiway for Runway 4L-22R and a connector taxilane to extend Taxilane A to provide access to the new terminal. Responsibilities included performing a project constructability review.
09/19 - 03/20	MaxPave Roadway Program: PM/CM of Utility Rehabilitation – New Orleans, LA Principal Engineer responsible for interagency coordination, project management, contract administration, construction management, assessment, and resident inspection services for the CNO DPW and SWBNO combined utility rehabilitation initiative. The project involves 50 to 75 service cuts weekly to conduct the needed point repairs to the sewer and water infrastructure. Completed on-time and on-budget, Mr. Pugh's primary duties included client service management and civil engineering and utility impacts subject matter expertise.
12/10 - 01/17	Regional Transit Authority Streetcar Expansion Program – Construction Management Plus Principal-in-Charge for this streetcar expansion program, where Royal provided construction management and inspection services, document administration, and change order management. Services also included estimating and review of potential change orders and monitoring differing site conditions encountered during construction. The project consists of 14,400 track feet of continuously welded rail, installation of the half grand union at Canal and N. Rampart, an embedded double cross over at Frenchman & Elysian Fields, refurbishment of over 40 historic light poles to include LED bulbs, overhead catenary system installation, installation of traction powered substation, utility relocation and upgrades, and road milling and repaving. Mr. Pugh's team observed demolition, excavation, utility re- location, concrete, asphalt, earthwork, and track-work to ensure compliance with drawings and specifications.
11/10 - 08/11	Principal Engineer for this road construction project. Royal worked directly for the Naval Facilities Engineering Command Southeast as the prime contractor. This project consisted of the construction of a 1,300-foot asphalt roadway and included the construction of stormwater drainage, sidewalks, concrete driveways, and solar street lighting. Through value engineering efforts, Mr. Pugh reduced NAVFAC's cost by \$800K and reduced the project schedule by 50 days. Royal was also responsible for the development and maintenance of the Stormwater Pollution Prevention Plan (SWPPP), Environmental Protection Plan (EPP), Health & Safety Plan (HASP), and Accident Prevention Plan (APP).
03/07 - 10/09	Roadway Restoration Project – St. Bernard Parish, LA Lead Design Engineer and Project Principal responsible for engineering, roadway plans/design, and construction management services for the restoration of all concrete and asphalt roadways, including associated infrastructure, including sidewalks, driveways, drainage, sewer, and water systems, that suffered damage during Hurricane Katrina and the recovery process. Mr. Pugh was the engineer in responsible charge for all design and served as the primary technical resource for contractor questions and challenges encountered during construction.
01/98 - 08/00	DOTD: Off System Bridge Program – Iberia Parish, LA Mr. Pugh was responsible for maintaining and supervising all Iberia Parish's Off-System Bridge Program projects. This project included intermediate inspection of bridges, recommendations for repairs, supervised repair work, coordination with DOTD and Parish officials, and maintenance of detailed bridge files.



Firm emplo	oyed by:	Royal Engineers and C	onsultants				
Name	Beau 1	ate, PE			Years of relevant experience with this employer	14	
Title	Senior	r Engineer			Years of relevant experience with other employer(s)	9	
Degree(s) /	Years /	Specialization		BS /1	998/ Civil Engineering		
Active regis	stration	number / state / expira	tion date	Profe	essional Engineer, Civil: LA #30990 (Exp. 03/31/24)		
Year regist	ered	2004	Discipline	Profe	essional Engineer, Civil		
Contract ro	ole(s) / b	rief description of respo	onsibilities	Respo	onsible Charge/Project Manager, Overall management of th	e project	
Experience (mm/yy-m		· ·			the proposed contract; i.e., "designed drainage", "designe cover the years of experience specified in the applicable M		
22 years of experience		governmental organizat design, materials testing accordance with LADOT	ions. His specific g, concrete repai D and AASHTO d	civil de rs to ex esign g	and delivering civil, coastal, and environmental projects for privatesign project experience includes but is not limited to asphalt and cisting parking lots and roadways, drainage design, utility infrastrucuidelines and specifications. Mr. Tate has successfully collaborate OCD-DR, LADOTD, LDEQ, GOHSEP, FEMA, USACE, and USEPA.	concrete roadway icture, and design in	
		Polly Lane Extension, La	fayette, LA				
2021		Role: Project Manager and Lead Engineer. Contracted services: Design services for the extension and connection of both existing deadend streets of Polly Lane, inclusive of roadway reconstruction and widening to its existing section to Verot School Road. The approximate length of the new roadway is 1,080 linear feet and the length of improvements to the existing roadway is 930 linear feet. Responsibilities: Design services and oversight.					
08/15-01/22	2	construction management the community along lbe and environmentally gre drainage into the system	ent services for the eria Street locate een rubberized si n and the selecte	ne insta ed in Yo dewalk	RIDGE DESIGN: Youngsville, LA. Senior Engineer responsible for dallation of a new sidewalk and pedestrian bridge to promote walk bungsville. A cost analysis was performed on 3 variations of sidew (s). Design services included a drainage analysis of the area to incoerized sidewalk and a pedestrian bridge. Plans and specifications	ing and bicycle traffic in alk (concrete, asphalt, rporate subsurface	
Consolidated Government for the design of Boulevard and Settlers Trace Boulevard. Ser performing engineering design and analyses		of a de Service ses for	vette, LA. Senior Engineer on the team providing engineering servedicated right turn lane and second left turn lane at the intersection consist of preparing plans and specifications for construction or widening of the concrete roadway, evaluation of the existing drawsting drainage system. Additional project features include road seconds.	ion of Camellia f the project and ninage infrastructure,			
12/15-11/21		ST. BERNARD HMP CAN of existing culvert struct hydraulic calculations fo	AL CROSSINGS: ures located wit r these structure RAS. Mr. Tate als	hin the es base so assis	nard Parish, LA. Design Engineer responsible for an evaluation of drainage canals of St. Bernard Parish, Louisiana. Mr. Tate assisted on the same open-channel flow principles used by software suited with calculations for the appropriate sizing of replacement arry concept drawings.	d in performing tes such as the EPA	



Firm emplo	yed by:	Royal Engineers and Consultants			
Name	Kathe	rine Foreman, PE		Years of relevant experience with this employer	7
Title	Professional Engineer			Years of relevant experience with other employer(s)	0
Degree(s) /	Years /	Specialization	BS/	2017 / Civil Engineering	
Active regis	tration	number / state / expiration date	4603	31 / LA / 3-31-2024	
Year registe	ered	2021 Discipline	Prof	essional Engineer, Civil	
Contract ro	le(s) / b	rief description of responsibilities	Lead	Design Civil Engineer	
Experience (mm/yy-m		· ·		the proposed contract; <i>i.e.</i> , "designed drainage", "designed cover the years of experience specified in the applicable N	
Ms. Foreman has 7 years of experience in civil of drainage systems, asphalt and concrete road do control structures, commercial and residential swith DOTD design manuals and specifications, A HandH design and analysis such as HEC-HMS, H Foreman has significant experience preparing p			road dentia itions HMS, paring	I engineering design and construction management on project ty design, sidewalks, potable water distribution systems, gravity seal site design, foundation design, and retaining walls. Her expertise, ADA requirements, and AASHTO standards and the use of varioof HEC-RAS, DOTD HYDR programs, HY8, and Autodesk Storm and Splans and specifications to in accordance with DOTD standards. Traffic Control Technician	wer systems, flood se includes familiarity us software packages for Sanitary Analysis. Ms.
Project Manager for DOTD Off-System E Parish. Ms. Foreman's responsibilities in accordance with the Off-System Highwa for the bridge replacement in accordance Royal include topographic and boundar			ridge clude y Brid e with surve tion c	coan Canal Off System Bridge – Jefferson Parish, LA (OSBR) replacement of an existing slab span bridge located in an managing all aspects of design and client relations, overseeing page Program Guidelines, leading the hydraulic analysis and design the DOTD Hydraulics Manual, and coordinating survey efforts. Sey, preliminary plan production, right-of-way agreements and sk of views, categorical exclusion clearance, wetland studies, and ot	olan production in of for all viable alternatives Services provided by etches, and
08/15 - 01/2	2	project involving installation of RCP drain pedestrian bridges crossing waterways o interconnectivity of pedestrian travel. Re	ng en nage p on the espon eering	igineering design and engineering services during construction for piping within the existing roadside ditches; a 6' wide concrete side south side of Iberia St. from School St. to Sugar Mill Pond Subdivisibilities included design support; performing routine site visits; g support during construction, including utility coordination and	ewalk, including two vision allowing for greater providing construction



	Camellia: Settlers Trace Turn Lane – Lafayette, LA
12/17 - 02/22	Civil/Hydraulic Engineer on team providing engineering services to the LCG for the design of a dedicated right-turn lane and second left-turn lane at the intersection of Camellia Boulevard and Settlers Trace Boulevard. Services include preparing plans and specifications for project construction, performing engineering design and analyses for the widening of the concrete roadway, evaluation of the existing drainage infrastructure, and identifying required modifications to the existing drainage system. Responsibilities included design support; performing routine site visits; providing construction management/ administration, and engineering support during construction, including utility coordination, surveyor coordination; schedule coordination with contractor; facilitation set of on-site job shack; client coordination; lab testing coordination; coordination of traffic control operations and compliance with traffic control plan, and overseeing resident inspection services throughout construction.
	Polly Lane Extension – Lafayette, LA
08/15 - 11/21	Civil/Hydraulic Engineer responsible for performing engineering design services and construction management for the extension and connection of both existing dead-end streets of Polly Lane, inclusive of roadway reconstruction and widening to its existing section at Verot School Road. The approximate length of the new roadway is 1,080 linear feet and the length of improvements to existing roadway is 930 linear feet. The roadway extension/connection consists of a 2-lane asphaltic concrete roadway, a 32 ft diameter reinforced Class A concrete roundabout, curb and gutter and subsurface drainage, a concrete box culvert over Issac Verot Coulee Lateral 7, sidewalks, and lighting. As Engineer Intern, Ms. Foreman was responsible for performing engineering analyses for design of the storm drainage system, preparation of and revisions to construction documents, performing routine site visits, providing construction management/administration, and engineering support during construction, and overseeing resident inspection services throughout construction. As Project Manager, Ms. Foreman was responsible for invoicing, deliverables, scheduling, resourcing, and client coordination.
	Détente Road Rehabilitation – Youngsville, LA
06/15 - 06/17	Engineer Intern on team providing design, bidding and construction management services for the rehabilitation of Détente Road, consisting of mill & overlay of asphaltic pavement including asphaltic pavement patching. Responsibilities included coordination of testing laboratory requirements and support with change orders and work change directives related to additional locations.
	Missouri Street at Corinne Canal – St. Bernard Parish, LA
02/15 - Ongoing	Civil/Hydraulic Engineer on the Royal team contracted by St. Bernard Parish Government (SBPG) to provide Engineering Services for repairs, restorations and/or replacement of Parish owned roadway and bridges to their Pre-Katrina condition while preserving the historical value and intent of each facility and Engineering Services for replacement of 6 existing culverts with precast Con-Span structures. PW 19332, Missouri @ Corrine Bridge consisted of a Hazard Mitigation project to replace the preexisting two – 60" corrugated metal pipe culverts with a 26'-0" wide 72'-0" long clear span, precast concrete structure. Ms. Foreman was responsible for hydraulic analysis, site layout and grading, foundation design, wingwall design, and coordinating development of plans. During construction, responsibilities include submittal reviews (pile loads and con-span wingwall).
	Roadway Repairs – St. Gabriel, LA
08/19 - 01/20	Engineer Intern on team providing engineering design and engineering services during construction to mill and overlay four roadways including associated work to drive aprons and reconstruct one roadway including pavement removal, general excavation, soil cement, class II base course, asphaltic concrete pavement and associated work to drive aprons. Responsibilities included bid tabulation and recommendation for award.



Firm emp	loyed by:	Royal Engineers and	Consultants		
Name	Carter	O'Brien, PE		Years of relevant experience with this employer	3
Title	Profes	sional Engineer		Years of relevant experience with other employer(s)	8
Degree(s)) / Years /	Specialization		BS / 2013 / Civil Engineering	
Active reg	gistration	number / state / expi	ration date	43647 / LA / 3-31-2024	
Year regis		2019	Discipline	Professional Engineer, Civil	
		rief description of res		Civil Engineering Design/Constructability Review	
Experience (mm/yy-r		•		nt to the proposed contract; <i>i.e.</i> , "designed drainage", "design should cover the years of experience specified in the applicable N	
Mr. O'Brien is an Engineer with over 10 yes managed field operations, inspectors, projects for DOTD, FENd catch basins, drainage, and sidewalk projects accordance with DOTD standards.			tions, inspectors, porojects for DOTD, ge, and sidewalk pr TD standards.	years of heavy civil, roadway, drainage, and bridge construction experproject documentation and closeout on numerous projects. He has come EMA, and various other local agencies. He has extensively worked in as ojects. Mr. O'Brien has significant experience preparing plans and species, Traffic Control Technician, Certified Flagger	npleted road restoration sphalt paving, PCCP,
10/20 - On	ngoing	Project Engineer responservices for the City of construction activities recommendation for a	onsible for providing f New Orleans Dep on, included but was approval of month	b, Fairgrounds, and Seventh Ward Group B Roads – New Orleans, LA ag Construction Administration, Construction management as well as reartment of Public Works. Mr. O'Brien provided field management of the not limited to conducting progress meetings, dealing with resident conty pay estimates, assisting in field adjustments and using knowledge and on schedule and budget.	e contractor and all nplaints, review and
Services for the restoration of four roadwa of existing asphalt, Lime and Soil cement to			r on the Royal tear ration of four road ne and Soil cement ibilities during the	n contracted by the City of St. Gabriel to provide Construction Manager ways and the full re-construction of one roadway. This project's scope of treatments, asphalt binder and wearing overlay. Mr. O'Brien performe Construction phase, assisted in design alterations during construction, a	consisted of cold planing ed construction
10/22 – Current		Project Manager responsible field representation, so Terminal on the Gulf I long by 265 feet wide 14" and 16" in diamet	onsible for providing port NC ntracoastal Water consisting of pre-cer with a 3/8" wall	lourdan Rd Wharf Terminal Substructure Repairs, Port of New Orleans of construction management services, including constructability review LA with project close out for the repair of the substructure of the whar way in New Orleans. The existing wharf is more than 40 years old, meas east and cast- in-place deck elements supported by 2,000 open-ended statickness and contain a fibrous jacket on the top 6 to 8 feet that is knownstruction Management at Risk (CMAR).	rs, document control, f at the Jourdan Road sures 1,400 linear feet teel pipe piles which are



01/23 – Current	Construction Management and Estimating Services for Nashville Wharf A Substructure Repairs, Phase 2, Port of New Orleans Project manager responsible for providing construction management services including cost estimating, constructability reviews, document control, field representation, and supporting Port NOLA with project close out for the repair of the substructure of the Nashville Wharf "A" facility located on the Mississippi River in New Orleans, LA. The existing wharf was constructed in 1960 and 1961 and is approximately 2,400 linear feet long and 214 feet wide and supported by approximately 5,371 steel piles. The steel pile type varies throughout the structure. The delivery method for the project is Construction Management at Risk (CMAR).
06/17 - 08/20	Sales Tax Street and Road Rehabilitation Program – East Baton Rouge Parish, LA Mr. O'Brien assisted the Project Engineer for this project which began in 1990. Mr. O'Brien provided oversight of inspectors, developed plans and quantities for upcoming projects, handled partial estimates and change orders and assisted the project engineer on project administration for the past 5 years. These projects include a variety of rehabilitations jobs; PPC paving patching, asphalt patching, asphaltic concrete overlay, crack sealing and full reconstruction including soil cement. Mr. O'Brien has served as Engineer on the following projects: 14-09 Winbourne Ave, 14-15 Crack Sealing, 15-01 Carrington Place, 15-02 / H.010648 Acadian Thruway Project, 15-03 Santa Maria, 15-04 Magnolia Trace & Shadows of White Oak, 15-05 Brookstown, 15-06 / H.010650 OLOL Project, 15-07 Old Perkins Barringer Foreman, 15-08 Woodale & Lobdell, 15-09 Pearirs Road & Comite Drive, 15-10 Crack Sealing, 15-11 PCC Partial Depth Patching, 15-12 Stumberg, 16-01 / H.011364 Goodwood Blvd., 16-02 / H.011363 Sherwood Blvd., 16-03 Sherwood Forest Streets, 16-04 Dalyrmple, 16-05 Bluebonnet and Nicholson, 16-06 Arbor Walk, 16-07 Choctaw, Prescott and Airway, 16-09 Goodwood and Sherwood Forest, 16-10 / H.011842 Chocktaw Drive Pavement Preservation. (DPW Project No. 15-CEST-0001)
01/19 - 08/19	I-10 Widening, LA 347 to Atchafalaya Floodway Bridge Route As EIT for this 3.436-mile, \$52 million project to widen the westbound lanes of I-10 includes total reconstruction of the existing lanes both east and westbound, and widening of four structures in St. Martin, Parish, Mr. O'Brien was responsible for Critical Path Method schedule review.
08/14 - 08/16	H.003432 / US-51 Business Roundabouts – Hammond, LA Senior Field Engineer responsible for problem identification and resolution in the field. This included preparing, designing, submitting, and revising concrete and asphalt mix designs in accordance with the project plans and specifications. Mr. O'Brien updated critical path method (CPM) schedule each month, prepared as-built plans during construction to reflect in field changes, and performed traffic control design during construction. He submitted numerous traffic control plans during construction phase changes and ensured the TC plans were in accordance with the MUTCD. Various drainage structures had to be altered to accommodate in field conflicts, for which Mr. O'Brien calculated slope, made drainage structure drawing adjustments, and ensured all changed structures met the project specifications. In addition, he was responsible for OSHA-compliant safety measures being exercised in the field; surveying; and change order management and quality control on all project materials including asphalt density testing, base density testing, concrete cylinders, soil cement densities and striping reflectivity testing.



Firm employed by	: Royal Engineers and Consultants				
Name Cassid	ly Melancon, El	Years of relevant experience with this employer	1		
Title Design	n Engineer	Years of relevant experience with other employer(s)	2		
Degree(s) / Years /	Specialization	BS /2020/Civil Engineering			
Active registration	number / state / expiration date	Civil Engineering / State of Louisiana/ Engineer Intern 0034626/	03-31 -2025		
Year registered	2020 Discipline	Engineer Intern, Civil			
Contract role(s) / b	rief description of responsibilities	Roadway and Hydraulic Design			
Experience dates	Experience and qualifications releva	nt to the proposed contract; i.e., "designed drainage", "design	ned girders", "designed		
(mm/yy-mm/yy)	•	should cover the years of experience specified in the applicable N	ЛPR(s).		
10/22-01/23	Odyssey House Parking Lot Design, New	·			
		nent of design plans for an approximately 7854 square foot lot for the			
	, , , , , , , , , , , , , , , , , , , ,	ntation of permeable pavement system to comply with City of New Orl			
		ring site grading plans, concrete joint layout, and performing pre- and performing pre- and performing 2208.7 SE of	·		
	_	cures include approximately 3552.8 SF of concrete paving, 2298.7 SF of permeable pavers, 2298.7 rse, 239.9 LF of barrier curbing, 173.3 LF of perforated underdrain pipes, 105.7 LF of PVC			
	drainage pipe, 2 drain inlets, and paveme	· · · · · · · · · · · · · · · · · · ·	5, 103.7 LI OIT VC		
11/22-Present		aster Recovery PM Services, Cameron Parish			
	•	/ Construction Management / Project Management / Coastal Services / Disaster Recovery			
	Services / Architecture Services				
	,	for conceptual design of guardrails for installation of 230kV Transmiss	•		
	_	quirements, the necessity of guardrails, and preliminary guardrail leng			
		OTD Right-of-Way. Analysis included measurement of offsets distance	-		
	· ·	th as ditches and wetland areas for over 300 power poles throughout to Transmission Line design drawings	ne system utilizing aeriai		
11/22-Present	imagery, topographic survey data, and the	ion Facility AE, Location: Belle Chasse, LA			
11/22 11636116	_	for civil design of site grading, roadway vertical alignment, and storm	water analysis and design		
		and Military design standards. Contracted services include architectur			
		to construct a new entry control facility including a Visitor Control Cer			
		and associated site infrastructure for the Naval Air Station Joint Reser			
		clude a duress alarm system, overhead canopy for commercial vehicle			
		s control lane islands, permanent passive barriers, traffic control arms,	traffic signalization,		
	phasing to maintain existing operation le	vels, and all utilities and pavements.			



11/22-Present	SBPG East Bank Sediment Transport Corridor – Highway 15 Road Reconstruction, Plaquemines Parish, LA Engineer Intern responsible for structural design of box culverts and retaining walls, guardrail design, temporary traffic control plans, and preparing quantity takes and cost estimates for the design of roadway regrading and reconstruction to facilitate installation of a permanent pipeline casing adjacent to the Mississippi River Levee. The permanent pipeline casing is required as part of a proposed corridor through Plaquemines and St. Bernard Parishes that would deliver dredged sediment from point bars within the Mississippi River to marsh creation areas within the Breton Sound.
2018	Various Projects Prior to Royal Structures: Designed multiple steel structures of varying sizes and functionality and corresponding concrete foundations, calculated design loads based on the intended function each proposed structure. Drainage: Calculated surface runoff in areas where improvement was needed and designed multiple drainage systems, designed a simple pipe-flow system and calculated the corresponding velocities and losses. Project Management: Estimated quantities and material costs to support budgeting and costing of large-scale projects, conducted multiple site visits to ensure that projects were design accurate and on track



Title Design Engineer Years of relevant experience with other employer(s) Degree(s) / Years / Specialization Active registration number / state / expiration date 34870 / LA / 9-30-2023 Year registered 2021 Discipline Engineer Intern, Civil Contract role(s) / brief description of responsibilities Roadway and Hydraulic Design Experience dates (mm/yy-mm/yy) intersection", etc. Experience dates should cover the years of experience specified in the applicable MPR(s). CAMELIA - SETTLERS TRACE TURN LANE: Lafayette, LA. Engineer Intern on team providing engineering services to the Lafayette Consolidated Government for the design of a dedicated right turn lane and second left turn lane at the intersection of Camellia Boulevard and Settlers Trace Boulevard. Services consist of preparing plans and specifications for construction of the project and performing engineering design and analyses for widening of the concrete roadway, evaluation of the existing drainage infrastructure, and identifying required modifications to the existing drainage system. Additional project features include road striping, sidewalk relocation, and street lighting. Mr. Bourgeois was responsible for providing construction administration and engineering support to the Project Engineer/Project Manager through construction phase of the project. Specific tasks included review and management of preconstruction quantities and labor hours, reviewing contractor and inspector pay applications, and site visits. POLLY LANE EXTENSION: Lafayette, LA. Engineer Intern responsible for construction management support during construction for the extension and connection of both existing dead-end streets of Polly Lane, inclusive of roadway reconstruction and widening to its existing section at Verot School Road. The approximate length of mproyement to existing regarday at Verot School Road. The approximate length of mproyement to existing regarday at Verot School Road. The proproximate length of mproyement to existing regarday at Verot School Road. The prop	Firm employe	ed by: Royal Engineers and	d Consultants						
Degree(s) / Years / Specialization Active registration number / state / expiration date 34870 / LA / 9-30-2023 Year registered 2021 Discipline Engineer Intern, Civil Contract role(s) / brief description of responsibilities Roadway and Hydraulic Design Experience dates Experience and qualifications relevant to the proposed contract; i.e., "designed drainage", "designed girders", "design intersection", etc. Experience dates should cover the years of experience specified in the applicable MPR(s). CAMELIA - SETTLERS TRACE TURN LANE: Lafayette, LA. Engineer Intern on team providing engineering services to the Lafayette Consolidated Government for the design of a dedicated right turn lane and second left turn lane at the intersection of Camellia Boulevard and Settlers Trace Boulevard. Services consist of preparing plans and specifications for construction of the project and performing engineering design and analyses for widening of the concrete roadway, evaluation of the existing drainage infrastructure, and identifying required modifications to the existing drainage system. Additional project features include road striping, sidewalk relocation, and street lighting. Mr. Bourgeois was responsible for providing construction administration and engineering support to the Project Engineer/Project Manager through construction phase of the project. Specific tasks included review and management of preconstruction submittals, review and management of Dally Inspection Reports and Materials Testing reports, Tracking material/ construction quantities and labor hours, reviewing contractor and inspector pay applications, and site visits. POLLY LANE EXTENSION: Lafayette, LA. Engineer Intern responsible for construction management support during construction for the existing section at Verot School Road. The approximate length of the new roadway is 1,080 linear feet and the length of improvement to existing roadway is 930 linear feet. The roadway extension/connection consists of a 2-lane asphaltic concrete roadway wi	Name E	Brennon Bourgeois, El		Years of relevant experience with this employer	2				
Active registration number / state / expiration date 34870 / LA / 9-30-2023 Year registered 2021 Discipline Engineer Intern, Civil Experience dates Steprience and qualifications relevant to the proposed contract; i.e., "designed drainage", "designed girders", "design (mm/yy-mm/yy) intersection", etc. Experience dates should cover the years of experience specified in the applicable MPR(s). CAMELIIA - SETTLERS TRACE TURN LANE: Lafayette, LA. Engineer Intern on team providing engineering services to the Lafayette Consolidated Government for the design of a dedicated right turn lane and second left turn lane and second second second second performing engineering design and analyses for widening of the concrete roadway, evaluation of the existing drainage infrastructure, and identifying required modifications to the existing drainage system. Additional project features include road striping, sidewalk relocation, and street lighting. Mr. Bourgeois was responsible for providing construction and engineering support to the Project Engineer/Project Manager through construction phase of the project. Specific tasks included review and management of preconstruction submittals, review and management of Daily Inspection Reports and Materials Testing reports, Tracking material/ construction submittals, review and management of Daily Inspection Reports and Materials Testing reports, Tracking material/ construction and connection of both existing dead-end streets of Polly Lane, inclusive of roadway reconstruction and widening to its existing section at Verot School Road. The approximate length of the new roadway is 1,080 linear feet and the length of improvement to existing roadway is 930 linear feet. The roadway extension/connection consists of a 2-lane asphaltic concrete roadway with curb are gutter and subsurface drainage, a concrete box culvert over Issa C Verot Coulee Lateral 7, sidewalks, and lighting. Mr. Bourgeois was responsible for providing construction administration support to the Project Engineer and Project Mana	Title [Design Engineer		Years of relevant experience with other employer(s)	0				
Year registered 2021 Discipline Engineer Intern, Civil Contract role(s) / brief description of responsibilities Roadway and Hydraulic Design Experience dates (mm/yy—mm/yy) Experience and qualifications relevant to the proposed contract; i.e., "designed drainage", "designed girders", "design intersection", etc. Experience dates should cover the years of experience specified in the applicable MPR(s). CAMELIJA - SETTLERS TRACE TURN LANE: Lafayette, LA. Engineer Intern on team providing engineering services to the Lafayette Consolidated Government for the design of a dedicated right turn lane and second left turn lane at the intersection of Camellia Boulevard and Settlers Trace Boulevard. Services consist of preparing plans and specifications for construction of the project and performing engineering design and analyses for widening of the concrete roadway, evaluation of the existing drainage infrastructure, and identifying required modifications to the existing drainage system. Additional project features include road striping, sidewalk relocation, and street lighting. Mr. Bourgeois was responsible for providing construction administration and engineering support to the Project Engineer/Project Manager through construction phase of the project. Specific tasks included review and management of preconstruction submittals, review and management of Daily Inspection Reports and Materials Testing reports, Tracking material/construction quantities and labor hours, reviewing contractor and inspector pay applications, and site visits. POLLY LANE EXTENSION: Lafayette, LA. Engineer Intern responsible for construction management support during construction for the extension and connection of both existing dead-end streets of Polly Lane, inclusive of roadway reconstruction and widening to its existing section at Verot School Road. The approximate length of the new roadway is 1,080 linear feet and the length of improvement to existing roadway is 930 linear feet. The roadway extension/connection consists of a 2-lane asphal	Degree(s) / Ye	ears / Specialization		BS / 2021 / Civil Engineering					
Contract role(s) / brief description of responsibilities Roadway and Hydraulic Design Experience dates (mm/yy-mm/yy) Experience and qualifications relevant to the proposed contract; i.e., "designed drainage", "designed girders", "design intersection", etc. Experience dates should cover the years of experience specified in the applicable MPR(s). CAMELIA - SETTLERS TRACE TURN LANE: Lafayette, LA. Engineer Intern on team providing engineering services to the Lafayette Consolidated Government for the design of a dedicated right turn lane and second left turn lane at the intersection of Camellia Boulevard and Settlers Trace Boulevard. Services consist of preparing plans and specifications for construction of the project and performing engineering design and analyses for widening of the concrete roadway, evaluation of the existing drainage infrastructure, and identifying required modifications to the existing drainage system. Additional project features include road striping, sidewalk relocation, and street lighting. Mr. Bourgeois was responsible for providing construction administration and engineering support to the Project Engineer/Project Manager through construction phase of the project. Specific tasks included review and management of preconstruction submittals, review and management of Daily Inspection Reports and Materials Testing reports, Tracking material/construction quantities and labor hours, reviewing contractor and inspector pay applications, and site visits. POLIV LANE EXTENSION: Lafayette, LA. Engineer Intern responsible for construction management support during construction of the extension and connection of both existing dead-end streets of Polly Lane, inclusive of roadway reconstruction and widening to its existing readway is 930 linear feet. The roadway extension/connection consists of a 2-lane asphaltic concrete roadway with curb at gutter and subsurface drainage, a concrete box culvert over Issac Verot Coulee Lateral 7, sidewalks, and lighting. Mr. Bourgeois was responsible for providing c	Active registra	ation number / state / exp	iration date	34870 / LA / 9-30-2023					
Experience dates (mm/yy-mm/yy) Experience and qualifications relevant to the proposed contract; i.e., "designed drainage", "designed girders", "design intersection", etc. Experience dates should cover the years of experience specified in the applicable MPR(s). CAMELLIA - SETTLERS TRACE TURN LANE: Lafayette, LA. Engineer Intern on team providing engineering services to the Lafayette Consolidated Government for the design of a dedicated right turn lane and second left turn lane at the intersection of Camellia Boulevard and Settlers Trace Boulevard. Services consist of preparing plans and specifications for construction of the project and performing engineering design and analyses for widening of the concrete roadway, evaluation of the existing drainage infrastructure, and identifying required modifications to the existing drainage system. Additional project features include road striping, sidewalk relocation, and street lighting. Mr. Bourgeois was responsible for providing construction administration and engineering support to the Project Engineer/Project Manager through construction phase of the project. Specific tasks included review and management of preconstruction quantities and labor hours, reviewing contractor and inspector pay applications, and site visits. POLLY LANE EXTENSION: Lafayette, LA. Engineer Intern responsible for construction management support during construction for the extension and connection of both existing dead-end streets of Polly Lane, inclusive of roadway reconstruction and widening to its existing section at Verot School Road. The approximate length of the new roadway is 1,080 linear feet and the length of improvement to existing roadway is 930 linear feet. The roadway extension/connection consists of a 2-lane asphaltic concrete roadway with curb and gutter and subsurface drainage, a concrete box culvert over Issac Verot Coulee Lateral 7, sidewalks, and lighting. Mr. Bourgeois was responsible for providing construction administration support to the Project Engineer and Project Ma	Year registere	ed 2021	Discipline	Engineer Intern, Civil					
(mm/yy-mm/yy) intersection", etc. Experience dates should cover the years of experience specified in the applicable MPR(s). CAMELIA - SETTLERS TRACE TURN LANE: Lafayette, LA. Engineer Intern on team providing engineering services to the Lafayette Consolidated Government for the design of a dedicated right turn lane and second left turn lane at the intersection of Camellia Boulevard and Settlers Trace Boulevard. Services consist of preparing plans and specifications for construction of the project and performing engineering design and analyses for widening of the concrete roadway, evaluation of the existing drainage infrastructure, and identifying required modifications to the existing drainage system. Additional project features include road striping, sidewalk relocation, and street lighting. Mr. Bourgeois was responsible for providing construction administration and engineering support to the Project Engineer/Project Manager through construction phase of the project. Specific tasks included review and management of preconstruction submittals, review and management of Daily Inspection Reports and Materials Testing reports, Tracking material/ construction quantities and labor hours, reviewing contractor and inspector pay applications, and site visits. POLIY LANE EXTENSION: Lafayette, LA. Engineer Intern responsible for construction management support during construction for the extension and connection of both existing dead-end streets of Polly Lane, inclusive of roadway reconstruction and widening to its existing section at Verot School Road. The approximate length of the new roadway is 1,080 linear feet and the length of improvement to existing roadway is 930 linear feet. The roadway extension/connection consists of a 2-lane asphaltic concrete roadway with curb and gutter and subsurface drainage, a concrete box culvert over Issac Verot Coulee Lateral 7, sidewalks, and lighting. Mr. Bourgeois was responsible for providing construction administration support to the Project Engineer and Project Manager during t	Contract role	(s) / brief description of re	sponsibilities	Roadway and Hydraulic Design					
CAMELLIA - SETTLERS TRACE TURN LANE: Lafayette, LA. Engineer Intern on team providing engineering services to the Lafayette Consolidated Government for the design of a dedicated right turn lane and second left turn lane at the intersection of Camellia Boulevard and Settlers Trace Boulevard. Services consist of preparing plans and specifications for construction of the project and performing engineering design and analyses for widening of the concrete roadway, evaluation of the existing drainage infrastructure, and identifying required modifications to the existing drainage system. Additional project features include road striping, sidewalk relocation, and street lighting. Mr. Bourgeois was responsible for providing construction administration and engineering support to the Project Engineer/Project Manager through construction phase of the project. Specific tasks included review and management of preconstruction quantities and labor hours, reviewing contractor and inspector pay applications, and site visits. **POLLY LANE EXTENSION: Lafayette, LA. Engineer Intern responsible for construction management support during construction for the extension and connection of both existing dead-end streets of Polly Lane, inclusive of roadway reconstruction and widening to its existing section at Verot School Road. The approximate length of the new roadway is 1,080 linear feet and the length of improvement to existing roadway is 930 linear feet. The roadway extension/connection consists of a 2-lane asphaltic concrete roadway with curb and gutter and subsurface drainage, a concrete box culvert over Issac Verot Coulee Lateral 7, sidewalks, and lighting. Mr. Bourgeois was responsible for providing construction administration support to the Project Engineer and Project Manager during the construction phase of the project. Specific tasks included review and management of Daily Inspection Reports and Materials Testing reports, tracking material/construction quantities and labor hours, and reviewing contractor and inspector pay ap	Experience da	ates Experience and qu	alifications releva	nt to the proposed contract; i.e., "designed drainage", "desig	ned girders", "designed				
CAMELLIA - SETTLERS TRACE TURN LANE: Lafayette, LA. Engineer Intern on team providing engineering services to the Lafayette Consolidated Government for the design of a dedicated right turn lane and second left turn lane at the intersection of Camellia Boulevard and Settlers Trace Boulevard. Services consist of preparing plans and specifications for construction of the project and performing engineering design and analyses for widening of the concrete roadway, evaluation of the existing drainage infrastructure, and identifying required modifications to the existing drainage system. Additional project features include road striping, sidewalk relocation, and street lighting. Mr. Bourgeois was responsible for providing construction administration and engineering support to the Project Engineer/Project Manager through construction phase of the project. Specific tasks included review and management of preconstruction quantities and labor hours, reviewing contractor and inspector pay applications, and site visits. **POLLY LANE EXTENSION: Lafayette, LA. Engineer Intern responsible for construction management support during construction for the extension and connection of both existing dead-end streets of Polly Lane, inclusive of roadway reconstruction and widening to its existing section at Verot School Road. The approximate length of the new roadway is 1,080 linear feet and the length of improvement to existing roadway is 930 linear feet. The roadway extension/connection consists of a 2-lane asphaltic concrete roadway with curb and gutter and subsurface drainage, a concrete box culvert over Issac Verot Coulee Lateral 7, sidewalks, and lighting. Mr. Bourgeois was responsible for providing construction administration support to the Project Engineer and Project Manager during the construction phase of the project. Specific tasks included review and management of Daily Inspection Reports and Materials Testing reports, tracking material/construction quantities and labor hours, and reviewing contractor and inspector pay ap	(mm/yy-mm/	/yy) intersection", etc.	Experience dates s	hould cover the years of experience specified in the applicable	MPR(s).				
Boulevard and Settlers Trace Boulevard. Services consist of preparing plans and specifications for construction of the project and performing engineering design and analyses for widening of the concrete roadway, evaluation of the existing drainage infrastructure, and identifying required modifications to the existing drainage system. Additional project features include road striping, sidewalk relocation, and street lighting. Mr. Bourgeois was responsible for providing construction administration and engineering support to the Project Engineer/Project Manager through construction phase of the project. Specific tasks included review and management of preconstruction submittals, review and management of Daily Inspection Reports and Materials Testing reports, Tracking material/construction quantities and labor hours, reviewing contractor and inspector pay applications, and site visits. POLLY LANE EXTENSION: Lafayette, L.A. Engineer intern responsible for construction management support during construction for the extension and connection of both existing dead-end streets of Polly Lane, inclusive of roadway reconstruction and widening to its existing section at Verot School Road. The approximate length of the new roadway is 1,080 linear feet and the length of improvement to existing roadway is 930 linear feet. The roadway extension/connection consists of a 2-lane asphaltic concrete roadway with curb at gutter and subsurface drainage, a concrete box culvert over Issac Verot Coulee Lateral 7, sidewalks, and lighting. Mr. Bourgeois was responsible for providing construction administration support to the Project Engineer and Project Manager during the construction phase of the project. Specific tasks included review and management of Daily Inspection Reports and Materials Testing reports, tracking material/construction quantities and labor hours, and reviewing contractor and inspector pay applications. CNO STREET REPAIR – LEONTINE, VALMONT, CAMP, AND CHESTNUT: New Orleans, Louisiana. Royal provided main line drainage		CAMELLIA - SETTLER	S TRACE TURN LANI	:: Lafayette, LA. Engineer Intern on team providing engineering service	es to the Lafayette				
performing engineering design and analyses for widening of the concrete roadway, evaluation of the existing drainage infrastructure, and identifying required modifications to the existing drainage system. Additional project features include road striping, sidewalk relocation, and street lighting. Mr. Bourgeois was responsible for providing construction administration and engineering support to the Project Engineer/Project Manager through construction phase of the project. Specific tasks included review and management of preconstruction submittals, review and management of Daily Inspection Reports and Materials Testing reports, Tracking material/construction quantities and labor hours, reviewing contractor and inspector pay applications, and site visits. POLLY LANE EXTENSION: Lafayette, LA. Engineer Intern responsible for construction management support during construction for the extension and connection of both existing dead-end streets of Polly Lane, inclusive of roadway reconstruction and widening to its existing section at Verot School Road. The approximate length of the new roadway is 1,080 linear feet and the length of improvement to existing roadway is 930 linear feet. The roadway extension/connection consists of a 2-lane asphaltic concrete roadway with curb at gutter and subsurface drainage, a concrete box culvert over Issac Verot Coulee Lateral 7, sidewalks, and lighting. Mr. Bourgeois was responsible for providing construction administration support to the Project Engineer and Project Manager during the construction phase of the project. Specific tasks included review and management of Daily Inspection Reports and Materials Testing reports, tracking material/construction quantities and labor hours, and reviewing contractor and inspector pay applications. CNO STREET REPAIR – LEONTINE, VALMONT, CAMP, AND CHESTNUT: New Orleans, LA. Engineer Intern on team providing Engineering Design and Construction Administration Services for the City of New Orleans, LA. Engineer Intern on team providing Engineering		Consolidated Govern	ment for the design	of a dedicated right turn lane and second left turn lane at the interse	ction of Camellia				
and identifying required modifications to the existing drainage system. Additional project features include road striping, sidewalk relocation, and street lighting. Mr. Bourgeois was responsible for providing construction administration and engineering support to the Project Engineer/Project Manager through construction phase of the project. Specific tasks included review and management of preconstruction submittals, review and management of Daily Inspection Reports and Materials Testing reports, Tracking material/construction quantities and labor hours, reviewing contractor and inspector pay applications, and site visits. POLLY LANE EXTENSION: Lafayette, LA. Engineer Intern responsible for construction management support during construction for the extension and connection of both existing dead-end streets of Polly Lane, inclusive of roadway reconstruction and widening to its existing section at Verot School Road. The approximate length of the new roadway is 1,080 linear feet and the length of improvement to existing roadway is 930 linear feet. The roadway extension/connection consists of a 2-lane asphaltic concrete roadway with curb are gutter and subsurface drainage, a concrete box culvert over Issac Verot Coulee Lateral 7, sidewalks, and lighting. Mr. Bourgeois was responsible for providing construction administration support to the Project Engineer and Project Manager during the construction phase of the project. Specific tasks included review and management of Daily Inspection Reports and Materials Testing reports, tracking material/construction quantities and labor hours, and reviewing contractor and inspector pay applications. CNO STREET REPAIR – LEONTINE, VALMONT, CAMP, AND CHESTNUT: New Orleans, LA. Engineer Intern on team providing Engineerin Design and Construction Administration Services for the City of New Orleans for roadway enhancement and full reconstruction of streets and utilities in a portion of the Uptown neighborhood of New Orleans, Louisiana. Royal provided main line drainage design, wa		Boulevard and Settle	rs Trace Boulevard.	Services consist of preparing plans and specifications for construction	of the project and				
relocation, and street lighting. Mr. Bourgeois was responsible for providing construction administration and engineering support to the Project Engineer/Project Manager through construction phase of the project. Specific tasks included review and management of preconstruction submittals, review and management of Daily Inspection Reports and Materials Testing reports, Tracking material/construction quantities and labor hours, reviewing contractor and inspector pay applications, and site visits. POLLY LANE EXTENSION: Lafayette, LA. Engineer Intern responsible for construction management support during construction for the extension and connection of both existing dead-end streets of Polly Lane, inclusive of roadway reconstruction and widening to its existing section at Verot School Road. The approximate length of the new roadway is 1,080 linear feet and the length of improvement to existing roadway is 930 linear feet. The roadway extension/connection consists of a 2-lane asphaltic concrete roadway with curb at gutter and subsurface drainage, a concrete box culvert over Issac Verot Coulee Lateral 7, sidewalks, and lighting. Mr. Bourgeois was responsible for providing construction administration support to the Project Engineer and Project Manager during the construction phase of the project. Specific tasks included review and management of Daily Inspection Reports and Materials Testing reports, tracking material/construction quantities and labor hours, and reviewing contractor and inspector pay applications. CNO STREET REPAIR – LEONTINE, VALMONT, CAMP, AND CHESTNUT: New Orleans, LA. Engineer Intern on team providing Engineering Design and Construction Administration Services for the City of New Orleans, Louisiana. Royal provided main line drainage design, water line replacement design, and sewer line replacement design for portions of Camp Street, Leontine St., Valmont St., Coliseum St and Chestnut St. in accordance with New Orleans Department of Public Works and New Orleans Sewerage and Water Board requirements.		performing engineer	performing engineering design and analyses for widening of the concrete roadway, evaluation of the existing drainage infrastructure,						
Project Engineer/Project Manager through construction phase of the project. Specific tasks included review and management of preconstruction submittals, review and management of Daily Inspection Reports and Materials Testing reports, Tracking material/construction quantities and labor hours, reviewing contractor and inspector pay applications, and site visits. POLLY LANE EXTENSION: Lafayette, LA. Engineer Intern responsible for construction management support during construction for the extension and connection of both existing dead-end streets of Polly Lane, inclusive of roadway reconstruction and widening to its existing section at Verot School Road. The approximate length of the new roadway is 1,080 linear feet and the length of improvement to existing roadway is 930 linear feet. The roadway extension/connection consists of a 2-lane asphaltic concrete roadway with curb and gutter and subsurface drainage, a concrete box culvert over Issac Verot Coulee Lateral 7, sidewalks, and lighting. Mr. Bourgeois was responsible for providing construction administration support to the Project Engineer and Project Manager during the construction phase of the project. Specific tasks included review and management of Daily Inspection Reports and Materials Testing reports, tracking material/construction quantities and labor hours, and reviewing contractor and inspector pay applications. CNO STREET REPAIR – LEONTINE, VALMONT, CAMP, AND CHESTNUT: New Orleans, LA. Engineer Intern on team providing Engineering Design and Construction Administration Services for the City of New Orleans, Louisiana. Royal provided main line drainage design, water line replacement design, and sewer line replacement design for portions of Camp Street, Leontine St., Valmont St., Coliseum St and Chestnut St. in accordance with New Orleans Department of Public Works and New Orleans Sewerage and Water Board requirements. Mr. Bourgeois was responsible for supporting the design team by assisting with various tasks involving the plan review	2/21-02/22								
construction submittals, review and management of Daily Inspection Reports and Materials Testing reports, Tracking material/ construction quantities and labor hours, reviewing contractor and inspector pay applications, and site visits. POLLY LANE EXTENSION: Lafayette, LA. Engineer Intern responsible for construction management support during construction for the extension and connection of both existing dead-end streets of Polly Lane, inclusive of roadway reconstruction and widening to its existing section at Verot School Road. The approximate length of the new roadway is 1,080 linear feet and the length of improvement to existing roadway is 930 linear feet. The roadway extension/connection consists of a 2-lane asphaltic concrete roadway with curb are gutter and subsurface drainage, a concrete box culvert over Issac Verot Coulee Lateral 7, sidewalks, and lighting. Mr. Bourgeois was responsible for providing construction administration support to the Project Engineer and Project Manager during the construction phase of the project. Specific tasks included review and management of Daily Inspection Reports and Materials Testing reports, tracking material/construction quantities and labor hours, and reviewing contractor and inspector pay applications. CNO STREET REPAIR – LEONTINE, VALMONT, CAMP, AND CHESTNUT: New Orleans, LA. Engineer Intern on team providing Engineerin Design and Construction Administration Services for the City of New Orleans for roadway enhancement and full reconstruction of streets and utilities in a portion of the Uptown neighborhood of New Orleans, Louisiana. Royal provided main line drainage design, water line replacement design, and sewer line replacement design for portions of Camp Street, Leontine St., Valmont St., Coliseum St and Chestnut St. in accordance with New Orleans Department of Public Works and New Orleans Sewerage and Water Board requirements. Mr. Bourgeois was responsible for supporting the design team by assisting with various tasks involving the plan review			relocation, and street lighting. Mr. Bourgeois was responsible for providing construction administration and engineering support to the						
construction quantities and labor hours, reviewing contractor and inspector pay applications, and site visits. POLLY LANE EXTENSION: Lafayette, LA. Engineer Intern responsible for construction management support during construction for the extension and connection of both existing dead-end streets of Polly Lane, inclusive of roadway reconstruction and widening to its existing section at Verot School Road. The approximate length of the new roadway is 1,080 linear feet and the length of improvement to existing roadway is 930 linear feet. The roadway extension/connection consists of a 2-lane asphaltic concrete roadway with curb and gutter and subsurface drainage, a concrete box culvert over Issac Verot Coulee Lateral 7, sidewalks, and lighting. Mr. Bourgeois was responsible for providing construction administration support to the Project Engineer and Project Manager during the construction phase of the project. Specific tasks included review and management of Daily Inspection Reports and Materials Testing reports, tracking material/construction quantities and labor hours, and reviewing contractor and inspector pay applications. CNO STREET REPAIR – LEONTINE, VALMONT, CAMP, AND CHESTNUT: New Orleans, LA. Engineer Intern on team providing Engineering Design and Construction Administration Services for the City of New Orleans for roadway enhancement and full reconstruction of streets and utilities in a portion of the Uptown neighborhood of New Orleans, Louisiana. Royal provided main line drainage design, water line replacement design, and sewer line replacement design for portions of Camp Street, Leontine St., Valmont St., Coliseum St and Chestnut St. in accordance with New Orleans Department of Public Works and New Orleans Sewerage and Water Board requirements. Mr. Bourgeois was responsible for supporting the design team by assisting with various tasks involving the plan review									
POLLY LANE EXTENSION: Lafayette, LA. Engineer Intern responsible for construction management support during construction for the extension and connection of both existing dead-end streets of Polly Lane, inclusive of roadway reconstruction and widening to its existing section at Verot School Road. The approximate length of the new roadway is 1,080 linear feet and the length of improvement to existing roadway is 930 linear feet. The roadway extension/connection consists of a 2-lane asphaltic concrete roadway with curb are gutter and subsurface drainage, a concrete box culvert over Issac Verot Coulee Lateral 7, sidewalks, and lighting. Mr. Bourgeois was responsible for providing construction administration support to the Project Engineer and Project Manager during the construction phase of the project. Specific tasks included review and management of Daily Inspection Reports and Materials Testing reports, tracking material/construction quantities and labor hours, and reviewing contractor and inspector pay applications. CNO STREET REPAIR – LEONTINE, VALMONT, CAMP, AND CHESTNUT: New Orleans, LA. Engineer Intern on team providing Engineering Design and Construction Administration Services for the City of New Orleans for roadway enhancement and full reconstruction of streets and utilities in a portion of the Uptown neighborhood of New Orleans, Louisiana. Royal provided main line drainage design, water line replacement design, and sewer line replacement design for portions of Camp Street, Leontine St., Valmont St., Coliseum St and Chestnut St. in accordance with New Orleans Department of Public Works and New Orleans Sewerage and Water Board requirements. Mr. Bourgeois was responsible for supporting the design team by assisting with various tasks involving the plan review									
extension and connection of both existing dead-end streets of Polly Lane, inclusive of roadway reconstruction and widening to its existing section at Verot School Road. The approximate length of the new roadway is 1,080 linear feet and the length of improvement to existing roadway is 930 linear feet. The roadway extension/connection consists of a 2-lane asphaltic concrete roadway with curb at gutter and subsurface drainage, a concrete box culvert over Issac Verot Coulee Lateral 7, sidewalks, and lighting. Mr. Bourgeois was responsible for providing construction administration support to the Project Engineer and Project Manager during the construction phase of the project. Specific tasks included review and management of Daily Inspection Reports and Materials Testing reports, tracki material/construction quantities and labor hours, and reviewing contractor and inspector pay applications. CNO STREET REPAIR – LEONTINE, VALMONT, CAMP, AND CHESTNUT: New Orleans, LA. Engineer Intern on team providing Engineerin Design and Construction Administration Services for the City of New Orleans for roadway enhancement and full reconstruction of streets and utilities in a portion of the Uptown neighborhood of New Orleans, Louisiana. Royal provided main line drainage design, water line replacement design, and sewer line replacement design for portions of Camp Street, Leontine St., Valmont St., Coliseum St and Chestnut St. in accordance with New Orleans Department of Public Works and New Orleans Sewerage and Water Board requirements. Mr. Bourgeois was responsible for supporting the design team by assisting with various tasks involving the plan review		·							
existing section at Verot School Road. The approximate length of the new roadway is 1,080 linear feet and the length of improvement to existing roadway is 930 linear feet. The roadway extension/connection consists of a 2-lane asphaltic concrete roadway with curb an gutter and subsurface drainage, a concrete box culvert over Issac Verot Coulee Lateral 7, sidewalks, and lighting. Mr. Bourgeois was responsible for providing construction administration support to the Project Engineer and Project Manager during the construction phase of the project. Specific tasks included review and management of Daily Inspection Reports and Materials Testing reports, tracki material/construction quantities and labor hours, and reviewing contractor and inspector pay applications. CNO STREET REPAIR – LEONTINE, VALMONT, CAMP, AND CHESTNUT: New Orleans, LA. Engineer Intern on team providing Engineerin Design and Construction Administration Services for the City of New Orleans for roadway enhancement and full reconstruction of streets and utilities in a portion of the Uptown neighborhood of New Orleans, Louisiana. Royal provided main line drainage design, water line replacement design, and sewer line replacement design for portions of Camp Street, Leontine St., Valmont St., Coliseum St and Chestnut St. in accordance with New Orleans Department of Public Works and New Orleans Sewerage and Water Board requirements. Mr. Bourgeois was responsible for supporting the design team by assisting with various tasks involving the plan review									
to existing roadway is 930 linear feet. The roadway extension/connection consists of a 2-lane asphaltic concrete roadway with curb an gutter and subsurface drainage, a concrete box culvert over Issac Verot Coulee Lateral 7, sidewalks, and lighting. Mr. Bourgeois was responsible for providing construction administration support to the Project Engineer and Project Manager during the construction phase of the project. Specific tasks included review and management of Daily Inspection Reports and Materials Testing reports, tracki material/construction quantities and labor hours, and reviewing contractor and inspector pay applications. CNO STREET REPAIR – LEONTINE, VALMONT, CAMP, AND CHESTNUT: New Orleans, LA. Engineer Intern on team providing Engineerin Design and Construction Administration Services for the City of New Orleans for roadway enhancement and full reconstruction of streets and utilities in a portion of the Uptown neighborhood of New Orleans, Louisiana. Royal provided main line drainage design, water line replacement design, and sewer line replacement design for portions of Camp Street, Leontine St., Valmont St., Coliseum St and Chestnut St. in accordance with New Orleans Department of Public Works and New Orleans Sewerage and Water Board requirements. Mr. Bourgeois was responsible for supporting the design team by assisting with various tasks involving the plan review									
gutter and subsurface drainage, a concrete box culvert over Issac Verot Coulee Lateral 7, sidewalks, and lighting. Mr. Bourgeois was responsible for providing construction administration support to the Project Engineer and Project Manager during the construction phase of the project. Specific tasks included review and management of Daily Inspection Reports and Materials Testing reports, tracki material/construction quantities and labor hours, and reviewing contractor and inspector pay applications. CNO STREET REPAIR – LEONTINE, VALMONT, CAMP, AND CHESTNUT: New Orleans, LA. Engineer Intern on team providing Engineerin Design and Construction Administration Services for the City of New Orleans for roadway enhancement and full reconstruction of streets and utilities in a portion of the Uptown neighborhood of New Orleans, Louisiana. Royal provided main line drainage design, water line replacement design, and sewer line replacement design for portions of Camp Street, Leontine St., Valmont St., Coliseum St and Chestnut St. in accordance with New Orleans Department of Public Works and New Orleans Sewerage and Water Board requirements. Mr. Bourgeois was responsible for supporting the design team by assisting with various tasks involving the plan review		_							
responsible for providing construction administration support to the Project Engineer and Project Manager during the construction phase of the project. Specific tasks included review and management of Daily Inspection Reports and Materials Testing reports, tracki material/construction quantities and labor hours, and reviewing contractor and inspector pay applications. CNO STREET REPAIR – LEONTINE, VALMONT, CAMP, AND CHESTNUT: New Orleans, LA. Engineer Intern on team providing Engineering Design and Construction Administration Services for the City of New Orleans for roadway enhancement and full reconstruction of streets and utilities in a portion of the Uptown neighborhood of New Orleans, Louisiana. Royal provided main line drainage design, water line replacement design, and sewer line replacement design for portions of Camp Street, Leontine St., Valmont St., Coliseum St. and Chestnut St. in accordance with New Orleans Department of Public Works and New Orleans Sewerage and Water Board requirements. Mr. Bourgeois was responsible for supporting the design team by assisting with various tasks involving the plan review	02/21-10/21								
phase of the project. Specific tasks included review and management of Daily Inspection Reports and Materials Testing reports, tracking material/construction quantities and labor hours, and reviewing contractor and inspector pay applications. CNO STREET REPAIR – LEONTINE, VALMONT, CAMP, AND CHESTNUT: New Orleans, LA. Engineer Intern on team providing Engineering Design and Construction Administration Services for the City of New Orleans for roadway enhancement and full reconstruction of streets and utilities in a portion of the Uptown neighborhood of New Orleans, Louisiana. Royal provided main line drainage design, water line replacement design, and sewer line replacement design for portions of Camp Street, Leontine St., Valmont St., Coliseum St. and Chestnut St. in accordance with New Orleans Department of Public Works and New Orleans Sewerage and Water Board requirements. Mr. Bourgeois was responsible for supporting the design team by assisting with various tasks involving the plan review									
material/construction quantities and labor hours, and reviewing contractor and inspector pay applications. CNO STREET REPAIR – LEONTINE, VALMONT, CAMP, AND CHESTNUT: New Orleans, LA. Engineer Intern on team providing Engineering Design and Construction Administration Services for the City of New Orleans for roadway enhancement and full reconstruction of streets and utilities in a portion of the Uptown neighborhood of New Orleans, Louisiana. Royal provided main line drainage design, water line replacement design, and sewer line replacement design for portions of Camp Street, Leontine St., Valmont St., Coliseum St. and Chestnut St. in accordance with New Orleans Department of Public Works and New Orleans Sewerage and Water Board requirements. Mr. Bourgeois was responsible for supporting the design team by assisting with various tasks involving the plan review		_ · · · · · · · · · · · · · · · · · · ·							
CNO STREET REPAIR – LEONTINE, VALMONT, CAMP, AND CHESTNUT: New Orleans, LA. Engineer Intern on team providing Engineering Design and Construction Administration Services for the City of New Orleans for roadway enhancement and full reconstruction of streets and utilities in a portion of the Uptown neighborhood of New Orleans, Louisiana. Royal provided main line drainage design, water line replacement design, and sewer line replacement design for portions of Camp Street, Leontine St., Valmont St., Coliseum St and Chestnut St. in accordance with New Orleans Department of Public Works and New Orleans Sewerage and Water Board requirements. Mr. Bourgeois was responsible for supporting the design team by assisting with various tasks involving the plan review		-							
Design and Construction Administration Services for the City of New Orleans for roadway enhancement and full reconstruction of streets and utilities in a portion of the Uptown neighborhood of New Orleans, Louisiana. Royal provided main line drainage design, water line replacement design, and sewer line replacement design for portions of Camp Street, Leontine St., Valmont St., Coliseum St. and Chestnut St. in accordance with New Orleans Department of Public Works and New Orleans Sewerage and Water Board requirements. Mr. Bourgeois was responsible for supporting the design team by assisting with various tasks involving the plan review									
streets and utilities in a portion of the Uptown neighborhood of New Orleans, Louisiana. Royal provided main line drainage design, water line replacement design, and sewer line replacement design for portions of Camp Street, Leontine St., Valmont St., Coliseum St. and Chestnut St. in accordance with New Orleans Department of Public Works and New Orleans Sewerage and Water Board requirements. Mr. Bourgeois was responsible for supporting the design team by assisting with various tasks involving the plan review									
02/21-Ongoing water line replacement design, and sewer line replacement design for portions of Camp Street, Leontine St., Valmont St., Coliseum St. and Chestnut St. in accordance with New Orleans Department of Public Works and New Orleans Sewerage and Water Board requirements. Mr. Bourgeois was responsible for supporting the design team by assisting with various tasks involving the plan review			, ,						
and Chestnut St. in accordance with New Orleans Department of Public Works and New Orleans Sewerage and Water Board requirements. Mr. Bourgeois was responsible for supporting the design team by assisting with various tasks involving the plan review	02/21-Ongoing								
requirements. Mr. Bourgeois was responsible for supporting the design team by assisting with various tasks involving the plan review	02/21-Oligolile	-	•						
L WITH TESTIFIC TO HUMEN CONTINUES AND MAKING SHIFE ALL COMMON STANDARD PROPRIES AND TESTIFICATION OF THE STANDARD AND TESTIFICATION OF THE ST			•	,, , , , , , , , , , , , , , , , , , , ,	voiving the plan review				



Firm empl	oyed by:	Royal Engineers and C	onsultants				
Name	Laudu	n Landry, PE			Years of relevant experience with this employer	1	
Title	Design	Engineer			Years of relevant experience with other employer(s)	6	
Degree(s)		Specialization		BS/	2017 / Civil Engineering		
Active regi	stration	number / state / expira	tion date	Civil	Engineering / State of Louisiana/ Engineer Intern 0034626/	03-31 -2025	
Year regist	ered	2021	Discipline	Prof	essional Engineer, Civil		
Contract ro	ole(s) / b	rief description of respo	nsibilities	Road	dway Design		
Experience	dates	Experience and qualif	ications releva	nt to	the proposed contract; i.e., "designed drainage", "design	ed girders", "designed	
(mm/yy-m	nm/yy)	intersection", etc. Exp	erience dates :	should	d cover the years of experience specified in the applicable N	1PR(s).	
7 years experie		engineering plans and sp	pecifications on o	consul	DOTD, where he was involved in engineering design of bridge strutant projects. His experience includes acting as Engineer of Recore, H.014323, H.012071, H.014591, H.002337, H.011993), and Design	d (H.001666), Bridge	
Civil/Structural design engineer on Royal project team responsible for all engineering, design, surveying, administration and oversight services necessary for the maintenance/repair work to the Cameron-Creole damaged by Hurricane Laura. Features include: (1) Mangrove Bayou: Water Control Structure and Interior Water Control Structure, Interior Canal Plug, and Levee Breach, (3) Lambert Bayou: Water Control Structure of excessiltation and debris, placement of hauled in fill materials and rip rap, installation of sheet pile wall structure existing structures. Mr. Landry is performing structural engineering services for Final Design and serves o				ry for the maintenance/repair work to the Cameron-Creole Maint :: (1) Mangrove Bayou: Water Control Structure and Interior Canand Levee Breach, (3) Lambert Bayou: Water Control Structure and Levee Breach. General repair activities are inclusive of excavation materials and rip rap, installation of sheet pile wall structures, artructural engineering services for Final Design and serves on the F	enance Project (CS-04A) I Plug, (2) Grand Bayou: I Levee Breach, and (4) I and dredging of Ind mechanical repairs to Red Team Review panel.		
09/20-03/2	2	Civil/Bridge Engineer of	Record. This pro	ject in pe ind	nts – Webster Parish, LA (Project experience while employed at located engineering to design four replacement bridges on LA 160 cluded coordination with the road design team to bring the route astments.). The bridges were	
00/20 02/2	2	_		-	ement – Jefferson Parish, LA (Project experience while employe		
09/20-03/2	2			-	ect included the engineering design of a mechanical bridge to replace the existing swing span gn and detailing of the replacement bridge's operator house.		
					dsonville, LA (Project experience while employed at DOTD)		
09/20-03/2	Civil/Bridge Engineer. Project goal was to repair the pier protection fender system on pier 4 of the Sunshine bridge. The existing fenders						
09/20-03/2	2	H.014323 I-10: Miss River BR Fender Rep. (Pier 6) – East Baton Rouge Parish, LA (Project experience while employed at DOTD) Bridge Engineering task Manager for the rehabilitation / repair of Mississippi River bridge fenders for Pier 6. Mr. Landry's responsibilities included review of plans and specifications to ensure the new repair met the requirements set forth by the original design.					



Firm empl	loyed by:	Royal Engineers and	Consultants			
Name	Shaun	Tynes			Years of relevant experience with this employer	6
Title	Lead T	echnician			Years of relevant experience with other employer(s)	16
Degree(s)	/ Years /	Specialization		AAS	2000 Drafting and Design	
Active reg	sistration	number / state / expi	ration date	N/A		
Year regist	tered	N/A	Discipline	Draf	ting and Design	
Contract r	role(s) / b	rief description of res	ponsibilities	Draf	ting	
Experience (mm/yy–n		intersection", etc. E	xperience dates	should	the proposed contract; <i>i.e.</i> , "designed drainage", "designd cover the years of experience specified in the applicable	
06/23 - On	ngoing	H.015009 W. Metairie Avenue Over S. Suburban Canal Off System Bridge – Jefferson Parish, LA Drafter for DOTD Off-System Bridge (OSBR) replacement of an existing slab span bridge located in an urban area of Jefferson Parish. Mr. Tyne's responsibilities include Preliminary Plan production in accordance with the DOTD CAD Standards and Design Guidelines. Services provided by Royal include topographic and boundary survey, preliminary plan production, right-of-way agreements and sketches, and environmental services including solicitation of views, categorical exclusion clearance, wetland studies, and other information needed for the Environmental Clearance process.				
02/15 - 06,	5/17	Bartolo Drive at 20 Arpent Canal: St. Bernard Parish, Chalmette, LA CAD Technician on the Royal team contracted by St. Bernard Parish Government (SBPG) to provide Engineering Services for repairs, restorations and/or replacement of Parish owned roadway and bridges to their Pre-Katrina condition while preserving the historical value and intent of each facility and Engineering Services for replacement of 6 existing culverts with precast Con-Span structures. PW 19329, Bartolo Bridge consisted of a Hazard Mitigation project to replace the pre-existing two - 72" reinforced concrete pipe culverts with a 26'-0" wide clear span, precast concrete structure. Mr. Tynes performed CAD modeling produced construction plans for existing conditions and demo plans, site plans, grading plans, foundation plans, cross sections, and design details. The project also included storm drainage infrastructure, sidewalks and ADA ramps, guardrails, and relocation/protection of utilities.				
02/15 - On	Magistrate Street at Corinne Canal: St. Bernard Parish, Chalmette, LA CAD Technician on the Royal team contracted by St. Bernard Parish Government (SBPG) to provide Engineering Services for repairs, restorations and/or replacement of Parish owned roadway and bridges to their Pre-Katrina condition while preserving the historica value and intent of each facility and Engineering Services for replacement of 6 existing culverts with precast Con-Span structures. Pl 19925, Magistrate @ Corrine Bridge consisted of a Hazard Mitigation project to replace the pre-existing two - 96" corrugated meta culverts with a 26'-0" wide clear span, precast concrete structure. Mr. Tynes performed CAD modeling produced construction plans existing conditions and demo plans, site plans, grading plans, foundation plans, cross sections, and design details. The project also included storm drainage infrastructure, sidewalks and ADA ramps, guardrails, and relocation/protection of utilities.					eserving the historical on-Span structures. PW 96" corrugated metal pipe ed construction plans for ails. The project also



02/15 - Ongoing	Missouri Street at Corinne Canal: St. Bernard Parish, Chalmette, LA CAD Technician on the Royal team contracted by St. Bernard Parish Government (SBPG) to provide Engineering Services for repairs, restorations and/or replacement of Parish owned roadway and bridges to their Pre-Katrina condition while preserving the historical value and intent of each facility and Engineering Services for replacement of 6 existing culverts with precast Con-Span structures. PW 19332, Missouri @ Corrine Bridge consisted of a Hazard Mitigation project to replace the pre-existing two - 60" corrugated metal pipe culverts with a 26'-0" wide 72'-0" long clear span, precast concrete structure. Mr. Tynes performed CAD modeling produced construction plans for existing conditions and demo plans, site plans, grading plans, foundation plans, cross sections, and design details. The project also included storm drainage infrastructure, sidewalks and ADA ramps, guardrails, and relocation/protection of utilities.
02/15 - Ongoing	Mumphrey Road at 20 Arpent Canal: St. Bernard Parish, Chalmette, LA CAD Technician on the Royal team contracted by St. Bernard Parish Government (SBPG) to provide Engineering Services for repairs, restorations and/or replacement of Parish owned roadway and bridges to their Pre-Katrina condition while preserving the historical value and intent of each facility and Engineering Services for replacement of 6 existing culverts with precast Con-Span structures. PW 20172, Mumprhrey Rd @ 20 Arpent Bridge consisted of a Hazard Mitigation project to replace the pre-existing two - 60" Concrete Pipe Culverts with a 26'-0" wide 72 clear span, precast concrete structure. Mr. Tynes performed CAD modeling produced construction plans for existing conditions and demo plans, site plans, grading plans, foundation plans, cross sections, and design details. The project also included storm drainage infrastructure, sidewalks and ADA ramps, guardrails, and relocation/protection of utilities.
08/15 - 01/22	Iberia Street Sidewalk and Pedestrian Bridge Design: Youngsville, LA CAD Technician on the Royal Team. Job duties include, using AutoCAD Civil 3D to create proposed drainage pipe network, and drawings for proposed sidewalk installation. Responsible for providing plan and profile sheets detailing the removal and/or replacement of existing utilities and drainage, and providing details for installment of new sidewalks and subsurface drainage. Prepared plans in accordance with DOTD CAD Standards.
12/17 - 02/22	Camellia - Settlers Trace Turn Lane: Lafayette, LA Draftsmen responsible for creating drawings for a dedicated right turn lane and second left turn lane at the intersection of Camellia Boulevard and Settlers Trace Boulevard. Drawings consist of typical roadway sections, plan and profiles of proposed turn lanes, existing and design drainage maps, geometric details, joint layouts, sequence of construction, and cross sections. Polly Lane Extension: Lafayette, LA
08/15 - 11/21	CAD Technician on the Royal Team. Job duties include, creating typical roadway sections, plan and profile sheets, existing and design drainage maps as well as special details, and geometric details of added roundabout to the existing roadway.
02/18 - Ongoing	NOLA Capital Improvement Program, RR1 31 Milneburg Group B: New Orleans, LA CAD Technician supporting design services for four New Orleans City blocks: 5600 Block of Arts Street; 6200 Block of Spain Street; 6300 Block of Marigny Street; and 2200 Block of New York Street. Royal was tasked with providing Preliminary and Final Design Plans for road reconstruction, sidewalks and ADA ramps, drainage infrastructure improvements, and sewer utilities. Mr. Tynes was responsible for preparing design drawings including plan profile sheets and drainage maps. The Cove of Moss Bluffs Housing Development: Calcasieu Parish, LA
01/16 - 09/19	CAD Technician on the Royal Team. Job duties include, creating typical roadway sections, plan and profile sheets, existing and design drainage maps as well as geometric and special details.



Firm emplo	yed by:	Royal Engineers and Co	onsultants						
Name	DeWa	in Butler			Years of relevant experience with this employer	1			
Title	Lead T	echnician			Years of relevant experience with other employer(s)	18			
Degree(s) /	Years /	Specialization		Forn	nal training in AutoCAD, AutoCAD Map 3D, and Civil 3D				
Active regis	tration	number / state / expira	tion date	N/A					
Year registe	ered	N/A	Discipline	Draf	ting and Design				
Contract ro	le(s) / b	rief description of respo	onsibilities	Draf	ting				
Experience	dates	Experience and qualif	ications releva	nt to	the proposed contract; i.e., "designed drainage", "designed	d girders", "designed			
(mm/yy-m	nm/yy-mm/yy) intersection", etc. Experience dates should cover the years of experience specified in the applicable MPR(s).								
		Naval Air Station Joint F	Reserve Base Ne	w Orle	eans, NAVFAC P526U Visitor Control Center and Commercial Insp	ection Facilities, Belle			
		Chasse, LA							
		Role: Drafter/Designer. Contracted Services: Create, approve, and stamp, a design-build 100% for construction set of drawings/plans							
11/23-Ongo	ng	using all required UFC codes for a new visitor control center building, commercial vehicle inspection office, duress alarm system,							
		overhead canopy for commercial vehicle inspection, signage, and LED lane control signal lights, elevated access control lane islands,							
			e barriers, traffic control arms, traffic signalization, phasing to maintain existing operation levels, and all utilities and onsibilities: Design drawings for 30/50% submittal.						
		Parking Lot Design, Odessey House Louisiana, Inc., New Orleans, LA Role: Drafter/Designer. Contracted Services: Drafting construction drawings for the development of an approximately 7854 square foot							
		lot for the construction of an accessory parking lot, including implementation of permeable pavement system to comply with City of							
10/22-Ongo	ng	New Orleans stormwater ordinance. Construction features include approximately 3552.8 SF of concrete paving, 2298.7 SF of permeable							
20, 22 080	6	pavers, 2298.7 of 24" thick permeable paving base course, 239.9 LF of barrier curbing, 173.3 LF of perforated underdrain pipes, 105.7 LF							
		of PVC drainage pipe, 2 drain inlets, and pavement striping to delineate parking spaces Responsibilities: Development of title sheet,							
		•		•	s, grading and drainage plans, and details required for construction	•			
	Various Clients, AutoCAD drafting and design services, Various locations in South Louisiana								
		Role: AutoCAD Drafter	/Designer. Cor	ntracte	ed services: N/A; experience gained with previous employer.	Responsibilities:			
		Geotechnical plans an	d profiles, USA	CE pe	rmit maps; civil plans and profiles; civil sections; right-of-way	maps; soil boring and			
		CPT location maps; soi	il classification	maps	and wetland determination maps; potentiometric maps; land	d use maps; and cross			
		sections.							



Firm emplo	yed by:	Royal Engineers and C	onsultants			
Name	Willia	m Fontenot, PE			Years of relevant experience with this employer	2
Title	Senior	Engineer			Years of relevant experience with other employer(s)	8
Degree(s) /	Years /	Specialization		BS/	2012 / Civil Engineering	
Active regis	tration	number / state / expira	tion date	4103	36 / LA / 3-31-2024	
Year registe	ered	2016	Discipline	Prof	essional Engineer, Civil	
Contract ro	le(s) / b	rief description of respo	nsibilities	Qua	ality Assurance/Quality Control	
Experience	dates	Experience and qualif	ications releva	nt to	the proposed contract; i.e., "designed drainage", "designed	ed girders", "designed
(mm/yy–mi	m/yy)	intersection", etc. Exp	erience dates s	shoul	d cover the years of experience specified in the applicable MI	PR(s).
10 years of experience		inspection and repair. H economic approaches to	e has performed specific constru	on-si	erience in civil and structural engineering, construction consulting, te inspection of structural deficiencies of statewide projects and er problems related to various heavy construction projects.	
					ic Control Technician, Certified Flagger	
11/22 - Ongo	SBPG East Bank Sediment Transport Corridor – Highway 15 Road Reconstruction and Canal Crossings – Plaquemines and St. Berr Parishes, LA Civil/Structural Engineer responsible for designing canal crossing structures and sheetpile bulkhead systems, overseeing structural design of box culverts and retaining walls, and performing design reviews for the design of roadway regrading and reconstruction to facilitate installation of a permanent pipeline casing adjacent to the Mississippi River Levee. The permanent pipeline casing is require as part of a proposed corridor through Plaquemines and St. Bernard Parishes that would deliver dredged sediment from point bars within the Mississippi River to marsh creation areas within the Breton Sound.					rseeing structural d reconstruction to line casing is required
06/12-07/16	ò	H.002550 MacArthur Drive Interchange Completion: Jefferson Parish, LA As an Engineer Intern, Mr. Fontenot assisted with plan and elevation revision, performed quality checks of plans from other firms, designed curtain wall details, and designed overhead sign support addition. Tasks performed included: modification of existing geometric design of baseline for on/off ramps; detailed sections of roadway for graphical grade plans; used current design standards to detail and design curtain wall details for final plans; detailed and designed overhead sign support addition and layout for various locations throughout final design; proposed options for frontage road modifications and layout of roadway beneath bridge structure. Codes used included: AASHTO Roadside Design Guide, AISC Steel Construction Manual, ACI 318-11 Building Code Requirements for Structural Concrete, LADTOD Bridge Design Manual.				
10/21 - 04/2	2	Camellia - Settlers Trace Civil/Structural Engineer include a dedicated righ Services consist of prepa widening of the concrete existing drainage system	Turning Lane – providing engin t turn lane and some sing plans and some roadway, evaluand Additional proj	Lafaye eering econd pecific nation ect fe		rs Trace Boulevard. design and analyses for odifications to the g. Mr. Fontenot served



06/12 - 07/17	In-Depth Bridge Inspection of Complex Structures – St. Landry Parish, LA As an Engineering Intern, Mr. Fontenot performed in-depth inspection of the deck, superstructure, and substructure of the approach spans on the Krotz Springs Bridge over the Atchafalaya River. In this role, Mr. Fontenot also coordinated meetings between the inspectors; coordinated equipment rentals and staffed personnel; performed bridge inspections; and provided assessment report of bridges including potential repair plans. Codes used included: PONTIS Inspection Manual.
06/12 - 07/17	H.003182 Inner Harbor Canal Bridge Rehabilitation – Algiers, LA As an Engineering Intern, Mr. Fontenot designed traffic control and signage including detour plans and assisted in quantity checks and details for Final Plans Tasks performed included: used as-built plans and CAD software to layout and design traffic control options and detour paths for temporary lane closure during construction efforts; applied LADOTD Standards for Traffic Management and Signage; and refined and checked rehabilitation details and plans for final submittal. Codes used included: MUTCD, LADOTD Traffic Control Standard Plans, AISC Steel Construction Manual, and ACI 318-11 Building Code Requirements for Structural Concrete.
06/12-07/18	I-10 Lake Pontchartrain Bridge Deck Patching & Girder Painting – New Orleans, LA As an Engineering Intern, Mr. Fontenot performed field inspection of all bridges. Created Assessment Report. Designed traffic control and detour plans. Wrote TMP for final submittal. Prepared plans and details for repairs. Tasks performed included: planned for inspection and quantification of bridge deficiencies by preparing traffic control plans and reviewing previous inspection reports; used CAD software to develop detour plans and a TMP for the state's review; performed field inspection; compiled data from the field inspection to create an assessment report; and used as-built plans and current state standards to prepare and detail suggested repairs. Codes used included: MUTCD, LADOTD Traffic Control Standard Plans, AISC Steel Construction Manual, ACI 318-11 Building Code Requirements for Structural Concrete, AASHTO LRFD Bridge Design Specifications, and LADOTD Bridge Design Manual.
10/16-08/17	Yscloskey Vertical Lift Bridge Painting – St. Bernard Parish, LA As a Licensed Engineer, Mr. Fontenot assisted with design and details for a paint containment system, survey and geometric site layout of new operator house foundation, and phasing plans for different construction activities. Tasks Performed included: Site survey and layout using total station and automatic level, designed and detailed support system for paint containment, coordination of roadway and water-fairing traffic to optimize productivity during construction activities. Codes used included: AISC Steel Construction Manual, ACI 318-11 Building Code Requirements for Structural Concrete, DOTD Bridge Design Manual
12/15-07/16	Luling Bridge Deck Overlay and Repairs – St. Charles Parish, LA As an Engineer Intern, Mr. Fontenot revised original traffic control plans and diversion crossovers to expedite construction sequencing and feasibility. Updated drainage plan to match revised traffic control. Tasks Performed: geometric Design of Diversion Crossovers, hydraulic analysis of watershed area for new and existing drainage design, traffic control layout and phasing plans throughout the project, assisted construction efforts in the field using survey data and design plans, design of debris screen for sandblasting operations near adjacent traffic, quality control of final plans, quantification of cut/fill and roadway elements for cost estimates. Codes Used: AASHTO Roadside Design Guide, AISC Steel Construction Manual, ACI 318-11 Building Code Requirements for Structural Concrete, MUTCD, DOTD Traffic Control Standard Plans, AASHTO Guide Design Specifications for Bridge Temporary Works, DOTD Hydraulics Manual



Firm employed	by: Neel-Schaffer, Inc								
Name Dis	shili Young, PE, PTOE			Years of relevant experience with this employer	6				
Title Ser	nior Project Manager			Years of relevant experience with other employer(s)	15				
Degree(s) / Yea	rs / Specialization		BS/	2002 / Civil Engineering; MS / 2018 / Civil Engineering					
Active registrati	ion number / state / expirat	tion date	PE N	o. 33723 / LA / 09-30-2024					
Year registered	2008	Discipline	Civil						
Contract role(s)	/ brief description of respo	onsibilities	Road	Design Subject Matter Expert, Quality Assurance/Quality	Control				
Experience date	es Experience and qualif	fications releva		the proposed contract; i.e., "designed drainage", "desig					
(mm/yy–mm/yy				d cover the years of experience specified in the applicable I					
		Walker, LA (LA 1	6 to U	S 190) (S.P. No. 701-65-1534) Ms. Young assisted with the geor	netric design for the R-Cut				
12/14 - 08/17	and roundabout improv	ements, public o	utreac	ch and served as Project Manager and road design lead for the E	A while working at APTIM.				
	Includes multilane round	dabouts							
	_	•		arish, LA: Ms. Young is managing the preliminary and final design					
01/20 – Present			-	liamond interchange with a diamond roundabout interchange. ${ t I}$	The project includes a new				
		bridge over I-20 with sidewalks and four multilane roundabouts. This project includes a level 2 TMP							
		I-49 South at Verot School Road, S.P. No. H.011235.5: Ms. Young is managing the design services for the interstate design and service							
		road design (drainage, preliminary and final road design and TMP). This project which will construct 2.4 miles of mainline freeway, bridges							
04/18 – Present	_	and an interchange at the intersection of I-49 South/US 90 and Verot School Road. This project includes the design of a major bridge							
	<u> </u>	crossing at Verot Rd. and I-49 and a roundabout at the relocated intersection of Verot Rd and South Collage Rd. Neel-Schaffer (NSI) is							
	_	•	oject. NSI is designing the interstate mainline and frontage roadways, as well as, designing the						
				pleting the traffic design and TMP. Includes roundabout	d carridar hatwaan US 167				
		Southcity Parkway Extension - Lafayette, LA: This project will construct a new 1.7 - mile, 4 lane median divided corridor between US 167 (Johnston Street) with Kaliste Saloom Road. It includes three multilane roundabout intersections and a new bridge crossing of the							
12/17 – 07/20		Vermillion River. The roadway and drainage design is being completed in conformance with LADOTD guidelines. Ms. Young managed and							
12/17 07/20		assisted with the roadway, bridge hydraulics and roadway drainage design effort for this project. NSI provided public outreach,							
		environmental, road design and traffic services.							
				oung served as the engineer of record and managed the comp	letion of the roadway and				
08/17 – 03/19		drainage design services for this project which will widen LA 1026 (Juban Rd.), construct three roundabouts and two new frontage access							
		roadways, with storm drainage sewer systems.							
	Mandeville Bypass - Ma	ndeville, LA: Thi	s proje	ect will provide a new 3 mile median divided roadway with integr	al bike path connecting LA				
08/17 – Present	1088 near its interchans	1088 near its interchange with I-12 and US 190 near Fontainebleau Park. It will construct five roundabouts and multiple entrances to							
	Pelican Park. Ms. Young	is managing the	roadw	vay design services. Includes multiple multilane roundabouts.					
		-		nents: Ms. Young is serving as engineer of record for this proj					
08/17 – Present		rsection of LA 30	92 and	d Ham Reid Road. The roadway and drainage design were com	pleted in accordance with				
	LADOTD guidelines.								



S.P. No. 450-10-0159: I-10 Widening Design-Build Siegen Ln. (LA Hwy 3246) to Highland Rd. (LA Hwy 74) for LA DOTD: Ms. Young served
as Engineer and managed portions of the civil design for this project. This project involved the widening of I-10 from four lanes to six,
bridge reconstruction (I-10 over Wards Creek and I-10 over KCS Bridge), and drainage improvements along the corridor. In addition to
assisting with the roadway design, Ms. Young completed the H&H analysis and scour analysis for the Wards Creek Bridge. She also assisted
with the drainage design along the interstate corridor.
S.P. Nos. 454-01-0047 & 454-02-0025: I-12 Widening Design-Build (O'Neal Ln. to Pete's Hwy): Ms. Young served as Engineer for this
project which involved the widening of I-12 and bridge reconstruction (I-12 over Amite River (two bridges) and I-12 over O'Neal Lane (two
bridges)). In addition to assisting with the roadway design, Ms. Young assisted with the scour analysis and H&H analysis at the Amite River
as well as the drainage design along the interstate corridor.
W. Broussard Roundabout at Duhon Rd. (LA 724) This project will construct a roundabout and required drainage improvements. Project
Manager.
Bossier Parish Roadway, Bridge and Culvert Engineering, Damage Assessment and Reconstruction Services. Ms. Young managed the
civil portion of this project which included approximately 90 project sites consisting of bridges, roadway reconstruction, patching and
overlays, and new drainage structures.
LA 73 Turn Lanes: Ms. Young served as engineering design manager for this project which will construct turn lanes at multiple locations
along LA 73 in Ascension Parish. The roadway and drainage design were completed in accordance with LADOTD guidelines.
LA 27 Turn Lanes: Ms. Young served as engineering design manager for this project which constructed turn lanes at multiple locations
along LA 27 in Calcasieu and Cameron Parishes. The design was completed in accordance with LADOTD guidelines.
Stage 0 Feasibility Study Modern Roundabouts – Lafayette, LA: Road alignment, roundabout layout, and design, preparing cost estimates.
23 separate roundabout projects
Ms. Young has 20 years of experience including program management, engineering management, project management and engineering
design; management and design of interstate design-build projects, interstate design-bid-build projects, road design projects, drainage
projects, H&H Studies, environmental studies and feasibility studies. Some of her CE are as follows:
 Transportation Safety Systems (Highway Safety Manual Graduate Course), Auburn University, 2016
 ATSSA Traffic Control Supervisor and Technician Training Course, Baton Rouge, 2015
NHI Course No. 142005 - NEPA Transportation Decision Making, Baton Rouge, 2014
FHWA Highway Safety Manual Workshop, Baton Rouge, 2014
 Roadside Safety Design by the Federal Highway Administration and National Highway Institute, LTRC, 2010
Applying Inroads V8.9, LSU Continuing Education, 2010
Urban Street Design, University of Wisconsin, Madison,
Open Channel Design, University of Wisconsin, Madison,
Storm Sewer Design, University of Wisconsin,
Comprehensive Culvert Design, University of Wisconsin,
Maintaining Asphalt Pavements, University of Wisconsin,
 Using HEC-RAS to compute water surface profiles for floodplains, bridge and culvert hydraulics, University of Wisconsin,
Construction Issues in Louisiana, Lorman Education Services
Louisiana Construction Contracting for Public Entities, Lorman Education Services
DOTD's Traffic Engineering Process and Report (TEPR) training



Firm emplo	yed by:	Neel-Schaffer, Inc						
Name		guyen, PE			Years of relevant experience with this employer	6		
Title	Projec	t Engineer			Years of relevant experience with other employer(s)	7		
Degree(s) /	Years /	Specialization		BS/	2002 / Civil Engineering; MS / 2018 / Civil Engineering			
Active regis	tration	number / state / expirat	tion date	No.	38189 / LA / 03-31-2024			
Year registe	ered	2013	Discipline	Civil				
Contract ro	le(s) / b	rief description of respo	nsibilities	Road	d Design Support/Reviewer			
Experience	dates	Experience and qualif	ications releva	nt to	the proposed contract; i.e., "designed drainage", "designed	ed girders", "designed		
(mm/yy–mı	m/yy)	intersection", etc. Exp	erience dates	should	d cover the years of experience specified in the applicable M	IPR(s).		
06/13 – Pres	ant	Stage 0 Feasibility Study	Modern Round	dabout	ts			
00/13 - 1163	Serie				out, and design, preparing cost estimates. 23 separate roundabou	ut projects		
		,	•		udy in Natchitoches, LA. S.P. No. H.011402			
02/17 – 06/1	17	-	•		osed roundabout interchange (3 roundabouts) geometry interse	ections. Project Engineer		
		•		alterr	natives and cost estimates supporting the study.			
01/11 - 01/1	1.4	LA 447 Corridor Study, V		۱ ۸ ۵۵	rridor study to evaluate corridor improvements along LA 447 bet	awaan I A 16 and hurgass		
01/11-01/1	14			-	ncludes multilane roundabouts	.weeli LA 10 allu bulgess		
		LA 16: Roundabout @ L						
		_	. •	ut preliminary roadway plans in accordance with LaDOTD design guidelines, creating horizontal and				
09/14 – 08/1	15	vertical alignment layouts, modeling roadway to determine required right-of-way limits, developing sequence of construction, and						
		perform hydraulic analys	sis.					
		I-20: LA 544 Overpass Re	eplacement, Lin	coln P	arish, LA			
01/20 – Pres	ent	NSI is managing the preliminary and final design services for this project, which will replace the LA 544 Overpass diamond interchange						
02,20		with a diamond roundabout interchange. The new bridge over I-20 will include sidewalks and four multilane roundabouts. This project						
		includes a level 2 TMP.			4005.5			
		I-49 South at Verot Scho				of 1.40 South/US 00 and		
04/18 – Pres	ant	This project which will construct 2.4 miles of mainline freeway, bridges, and an interchange at the intersection of I-49 South/US 90 and Verot School Road. Work includes a major bridge design and a roundabout at the relocated intersection of Verot Rd and South Collage						
04/18 - F163	CIIL	Rd. NSI is designing the interstate mainline and frontage roadways (drainage, preliminary and final road design and TMP) as well as the						
					pleting the traffic design. Includes roundabout	and non just wen us the		
Southcity Parkway Extension, Lafayette, LA								
11/15 – 07/2	20	This project constructs a	new 1.7-mile, f	our-la	ne median divided corridor between US 167 (Johnston Street) wit	h Kaliste Saloom Road. It		
11/13-0//20	۷.				ctions and new bridge design. The roadway and drainage de	•		
		conformance with LADO	TD guidelines. N	ISI pro	vided public outreach, environmental, road design and traffic serv	vices.		



	US 90 Pearl River Bridges Environmental Assessment, St. Tammany Parish, LA and Hancock County, MS
07/45 Dusseut	Project includes the replacement of five bridges. This project also includes roundabout intersections. Project Engineer for over 75 line and
07/15 – Present	grade alternatives. Developed horizontal and vertical alignments, considering required drainage and ROW requirements were developed
	and analyzed for potential environmental impacts and costs. Includes a roundabout intersection
	H.009033: LA 44 Intersection Improvement @ LA 934, Ascension, LA: Responsible for developing roadway plans in accordance with
05/12 – 10/14	LaDOTD design guidelines, performing sub-surface drainage calculations, creating horizontal and vertical alignment layouts, modeling
	roadway to determined required right-of-way limits, and calculating quantities and cost estimates for bidding.
	I-10 New Orleans Master Plan
08/17 – 07/18	Ms. Nguyen provided engineering support in development of horizontal and vertical alignments of roadways, and geometric layouts of
08/17 - 07/18	traditional interchanges, with multiple bridges, alternative intersections, ramps, roundabouts, and HOV lanes to provide access to the
	Port of New Orleans.
	LA 22 (Dalwill to Rodger Storm) Corridor Study (Contract No. 4400004064, T.O. No. H.011454.1)
09/15 – 10/17	Includes analysis of six roundabout geometry intersections. Project Engineer responsible for line and grade geometric alternatives and
	cost estimates supporting the study.
	US 51 Business Corridor Study (I-12 to Coleman)
02/15 – 12/16	Includes analysis of three roundabout geometry intersections. Project Engineer responsible for line and grade geometric alternatives and
	cost estimates supporting the study.
02/15 – 10/16	US 51 Corridor Study (W University to I-55): Includes analysis of eight roundabout geometry intersections. Project Engineer responsible
	for line and grade geometric alternatives and cost estimates supporting the study.
	LA 27 turn lane improvements, Cameron and Calcasieu, LA
	Responsible for developing roadway plans following LADOTD design guidelines at three turn lanes along LA 27 at LGN plant entrances.
	Served as utility coordinator and provided engineering support during construction. Also, responsible for developing utility agreement
09/14 – 08/15	packages as part of utility coordination phase. The tasks included communication, site visitation and coordination with countless utility
	companies, LNG facility personnel and LADOTD to seamlessly reduce and address utility conflicts. Also, assisted the Contractor with design
	associated with concrete barrier, provided working drawings to assist with construction activities, and provided commercial driveway
	detail drawings and design at locations with large grade changes.
	Ms. Nguyen has over 13 years of experience as a Roadway Design Engineer, including over six years working for LADOTD roadway design.
	She is proficient with modeling and developing roadway plans in accordance with LADOTD design guidelines. She has completed numerous
	roadway construction plans, including roadway alignments, typical sections, cross sections, geometric details, graphical grades, drainage
Career History	design, construction sequencing, striping, and signing layout, and cost estimates. She also has completed countless interchange geometric
	layouts, roundabouts, and unconventional intersections following AASHTO and LADOTD design guidelines. She is experienced with utility
	coordination, creating detour plans, and working with Contractors and LADOTD Engineers to ensure the project is constructed according
	to plans. She is Certified as a Work Zone Traffic Control Supervisor, Technician and Flagger.



Firm empl	loyed by:	Neel-Schaffer, Inc								
Name		Shuckrow, PE			Years of relevant experience with this employer	8				
Title	Projec	t Engineer			Years of relevant experience with other employer(s)	0				
Degree(s)	/ Years /	Specialization		BS/	2014 / Civil Engineering					
		number / state / expiration	on date	PE N	o. 42746 / LA / 03-31-2025					
Year regis			Discipline	Civil						
		rief description of respon	•	Road	d Design Support/Reviewer					
Experience	. , ,	· · · · · · · · · · · · · · · · · · ·			the proposed contract; i.e., "designed drainage", "design	ed girders", "designed				
(mm/yy–n		·			d cover the years of experience specified in the applicable M					
, , , , ,	, , , , ,				ker, LA: Project Engineer for a corridor study to evaluate corridor					
01/11 - 01	/14		-		cluded the interchange at I-12. Assisted with geometric layouts and					
		multilane roundabouts.								
		Juban Road (LA 1026) Wid	dening, Livingst	on Pa	rish, LA: Final design for reconstruction of Juban Rd as a four-lane	median divided roadway				
08/14 – 03	/19	with multilane roundabouts intersections and a shared use path. Completed vertical and horizonal alignments and modeled the project								
		with Bentley software, assisted with the drainage design and preparation of plans.								
00/00		I-20: LA 544 Overpass Replacement, Lincoln Parish, LA: NSI is managing the preliminary and final design services for this project, which								
02/20 – Pre	esent	will replace the LA 544 Overpass diamond interchange with a diamond roundabout interchange. The new bridge over I-20 will include sidewalks and four multilane roundabouts. This project includes a level 2 TMP.								
					•	an uniday hatuyaan LIC 1C7				
		Southcity Parkway Extension - Lafayette, LA: This project will construct a new 1.7-mile, four-lane median divided corridor between US 167								
11/15 – Pre	esent	(Johnston Street) with Kaliste Saloom Road. It includes three multilane roundabout intersections and new bridge design. The roadway and drainage design are being completed in conformance with LADOTD guidelines. NSI provided public outreach, environmental, road design								
		and traffic services.								
		W. Broussard Roundabout at Duhon Rd. (LA 724): This project will construct a roundabout and required drainage improvements. Includes								
02/22 – Pre	esent	roundabout. Technical lead and engineer of record.								
00/15 0		LA 27 Left Turn Lanes for Cameron LNG Plant in Cameron Parish, LA: Assisted in roadway design, development of alignments, modeling,								
09/15 – Pre	esent	and preparation of plans.								
09/15 – Pre	acant	Ham Reid at LA 3092 Inte	rsection Impro	veme	nts: This project will construct a roundabout at the intersection of	of LA 3092 and Ham Reid				
		Road. The roadway and drainage design were completed in accordance with LADOTD guidelines.								
07/15 – Pre	esent				ed in geometric layout of roadway and development of alternative					
08/17 – 03	/20			•	oject will construct turn lanes at multiple locations along LA 73. T	ne roadway and drainage				
00, =: 00,	, = 0	design were completed in			-					
00/45 5				•	t will provide a new three-mile median divided roadway with inte	•				
03/15 – Pre	esent	LA 1088 near its interchange with I-12 and US 190 near Fontainebleau Park. It will construct five roundabouts and multiple entrances to Pelican Park. Work includes roadway design and multiple multilane roundabouts.								
					nd multiple multilane roundabouts. ssessment and Line and Grade Study, St. Martinville, LA: Includes fi	ivo roundahout goometri				
03/15 – Pre	ocant		•		Assisted in geometric design of roadway alternatives and in the d	•				
03/13 - PIE	csent		ins with state it	Jules.	Assisted in geometric design of roadway afternatives and in the d	evelopinent of honzontal				
		and vertical profiles.								



08/14 - 03/19	I-49 South at Verot School Road, S.P. No. H.011235.5: This project which will construct 2.4 miles of mainline freeway, bridges, and an interchange at the intersection of I-49 South/US 90 and Verot School Road. Work includes a major bridge design and a roundabout at the relocated intersection of Verot Rd and South Collage Rd. NSI is designing the interstate mainline and frontage roadways (drainage, preliminary and final road design and TMP) as well as the drainage along these corridors. NSI is also completing the traffic design. Includes roundabout design.
09/18 – 12/18	I-20 at 220 Interchange Improvement & BAFB Design-Build Project: The project included preliminary plan development for completing the existing partial interchange by adding a new flyover ramp, cloverleaf ramp, modifying existing ramps, and providing a new arterial roadway with a new bridge over the Kansas City Southern railroad. Mr. Shuckrow provided design support.
08/14 - 03/15	US 90 (Future I-49) LA 318 Interchange-Design Build Project: The Project included a new grade separated interchange at the existing LA 318 intersection, the reconstruction of the mainline of US 90 (future I-49) and a frontage road system. NSI developed interchange designs for the LA 318 overpass, the US 90 WB entrance ramp, and the frontage roads. Mr. Shuckrow provided design support.
12/2021 – Present	I-10 I-12 College Drive Design-Build Project: This project will improve the I-10 at College Drive exit by removing the weave that exists when I-10 westbound traffic crosses over several lanes to access the College Drive exit ramp. The westbound lanes for I-12 will be realigned to match the eastbound I-12 travel lanes more closely. Mr. Shuckrow is providing the independent design review for the roadway design.
11/19 – Present	IDIQ Contract for Design of Safety Projects (Districts 02, 61 & 62): This project will provide safety improvements for four parishes within three districts. The tasks under this project include stage 0 feasibility studies, planning / environmental, preliminary, and final design, and construction related engineering. Mr. Shuckrow is providing civil design support and drainage design.
Career History	Mr. Shuckrow joined Neel-Schaffer in January of 2014. In his time at Neel-Schaffer, he has worked in design of roadways, freeways, signalized and roundabout geometry intersections. He has worked in the design of drainage, horizontal and vertical profiles, and corridors. He has also worked in cost estimating of projects and in the preparation of roadway design plans.



Firm emp	loyed by	: Batture, LLC							
Name	Rober	rt Mora, PE, PLS			Years of relevant experience with this employer	9			
Title	Mana	aging Partner			Years of relevant experience with other employer(s)	12			
Degree(s)	/ Years /	Specialization		B.S./	2003/Civil Engineering				
Active reg	gistration	number / state / expirat	tion date	Profe	essional Civil Engineering – 35109/ LA/ 9-30-2024				
				Prof	Professional Land Surveyor – 5042/ LA/ 9-30-2024				
Year regis	stered	2009	Discipline	Civil Engineering					
		2010		Professional Land Surveyor					
Contract r	role(s) / b	rief description of respo	onsibilities	Surv	rey Lead and MPR 4				
Experienc	e dates	Experience and qualif	ications releva	nt to	the proposed contract; i.e., "designed drainage", "desig	ned girders", "designed			
(mm/yy-r	mm/yy)	intersection", etc. Exp	erience dates	should	d cover the years of experience specified in the applicable	MPR(s).			
		H.015009 W. Metairie	Avenue Over S. :	Suburk	ban Canal Off System Bridge – Jefferson Parish, LA				
			•		TD Off-System Bridge (OSBR) replacement of an existing slab spa	_			
urban area of Jefferson Parish, including topographic and boundary survey. Mr. Morea is the Surveyor of Record for the					rd for the project.				
	St. Anthony Green Streets (New Orleans, Louisiana)								
06/2040		St. Anthony Green Streets is part of the HUD National Resilience Disaster Competition funded Gentilly Resilience District. The St.							
06/2018 - 1	present	Anthony Green Streets project area lies between the London Avenue Canal and St. Anthony Avenue and Robert E Lee Boulevard and							
		Mirabeau Avenue. Batture performed all survey tasks in the project. Mr. Mora is providing civil engineering design support and is the Surveyor of Record for this \$13.4 Million project.							
		Claiborne Corridor (New Orleans, Louisiana)							
		This project aims to revitalize the corridor beneath the Claiborne overpass from Cleveland Avenue to Annette Street (approximately							
/		8,000 linear feet). Mr. Mora was the land surveyor of record for providing a lease survey which was used to create a land lease between							
05/2017 - լ	present	the City of New Orleans and the LADOTD. After finalizing the lease agreement, Mr. Mora supervised the preparation of right of way and							
		topographic surveys for use during the design of this transformative project. The project will take place in 4 phases. To date, the first							
		two phases of survey are complete.							
		SWB Emergency Generator (New Orleans, Louisiana): Following the Aug 5, 2017, floods in New Orleans, Batture was contracted to							
		provide land surveying for the emergency design and installation of five generators and electric service lines to provide backup power to							
08/2017 –	8/2017	five existing drainage pump stations. Mr. Mora was the land surveyor of record for this project providing topographic and utility							
		location surveys. The work, which normally would be delivered in 30-45 days, was delivered in 6 days per the client's request to							
		expedite the work.							



Firm empl	loyed by:	Batture, LLC								
Name	Paul N	Mattingly, El			Years of relevant experience with this employer	2				
Title	Party	Chief / Survey / Civil Designer			Years of relevant experience with other employer(s)	4				
Degree(s)	/ Years /	Specialization		B.S./	2016/ Civil Engineering					
Active reg	istration	number / state / expira	ation date	EI/ 3	3363/ LA/ 9-30-2023					
Year regist	tered	N/A	Discipline	N/						
Contract r	ole(s) / b	rief description of resp	onsibilities	Surv	ey Party Chief					
Experience	e dates	Experience and quali	fications releva	nt to	the proposed contract; i.e., "designed drainage", "designed	ed girders", "designed				
(mm/yy–n	mm/yy)				d cover the years of experience specified in the applicable M					
		Nashville Wharf "A" Su	bstructure Surve	y and	Repair (New Orleans, Louisiana): The Nashville Wharf "A" was co	nstructed in 1960 &				
		1961. The wharf has been modified and repaired multiple times since its original construction. In 2017, a section of the wharf								
		experienced a deck failure due to severely deteriorated substructure piling. The resulting project repaired the failed deck section and								
11/2021 –	nrocont	surrounding piling, surveyed the remainder of the wharf substructure, and began piling repairs along the length of the wharf. The prior								
11/2021 —	present	substructure repair project was not fully completed, with some areas and individual piles being only partially repaired. The project was								
		met with challenges from varying existing conditions and difficulty performing repairs in fluctuating river levels. Batture has been hired								
		to perform a substructure inspection of the wharf and develop a repair project to restore piling capacity and provide corrosion								
		protection to the wharf substructure as a whole. Mr. Mattingly was the survey party chief for this project.								
İ		St. Bernard Campus Water Resilience Project (New Orleans, Louisiana): Batture, LLC is performing the surveying and assisting in the								
		engineering design of the water management project along Bayou St John and within the Gentilly Resilience District. Batture, LLC is								
06/2020 –	present	providing surveying support services to assist with design and construction related to the St Bernard Stormwater Resilience Project,								
		including right of way investigation, boundary, topography, utility, and control surveying. Mr. Mattingly is the survey party chief for this								
		project.								
		_	•		ans, LA): The Pontilly Neighborhood Stormwater Network project					
					n Park and Gentilly Woods neighborhoods through the constructio	_				
11/2019 –	01/2022				ents to the Dwyer Canal with a network of interventions along str					
11/2013	01/2022				tormwater. Batture is providing surveying services as a subconsul	_				
1		Construction. Batture's	s scope includes I	ayout	of construction features, as-built surveys and drawings, quantity s	surveys and drawings.				
		Mr. Mattingly is the sur	vey party chief fo	or this	project.					



Firm employed by: Batture, LLC								
Name Tylo	n Richard			Years of relevant experience with this employer	2			
Title Surv	ey Field Crew			Years of relevant experience with other employer(s)	1			
Degree(s) / Years	/ Specialization		B.S./	2021/ Civil Engineering				
Active registratio	n number / state / expira	tion date	N/A					
Year registered	N/A	Discipline	N/A					
Contract role(s) /	brief description of response	onsibilities	Surv	ey Field Crew/Survey Technician				
Experience dates	Experience and qualif	ications releva	nt to	to the proposed contract; i.e., "designed drainage", "designed girders", "designed				
(mm/yy-mm/yy)	intersection", etc. Exp	erience dates	should	d cover the years of experience specified in the applicable MPR(s).				
10/2020 – present	Resilience District. The second resilience District. The second residual re	St. Anthony Green Streets Resilience Project (New Orleans, Louisiana): Batture, LLC is leading the design team for this project within the Gentilly Resilience District. St. Anthony Green Streets is part of the HUD National Resilience Disaster Competition funded Gentilly Resilience District. The St. Anthony Green Streets project area lies between the London Avenue Canal and St. Anthony Avenue and Robert E Lee Boulevard and Mirabeau Avenue. The priority streets consist of Wildair Drive and Wingate Drive and two parks. The project goal is to improve the resilience of the neighborhood. For the St. Anthony project, there is heavy emphasis on the reduction of subsidence and to better connect the parks to the neighborhood. Batture performed all survey tasks in the project, including topographic survey and providing FFE's for the BCA. Interventions will take place within the street Right of Ways and the two parks. Mr. Richard is a drafter and designer for this project.						
11/2020 – 08/2021	Leonidas Group C & D (New Orleans, Louisiana): The City of New Orleans Department of Public Works is managing numerous Enhancement and Reconstruction projects throughout New Orleans. Batture is performing the professional surveying and eng							
06/2018 – present	engineering design of th providing surveying sup	e water manage port services to a	ment ssist v	(New Orleans, Louisiana): Batture, LLC is performing the surveying project along Bayou St John and within the Gentilly Resilience Districtly in the St Bernard Stormwater topography, utility, and control surveying. Mr. Richard is a drafter	rict. Batture, LLC is Resilience Project,			



Firm empl	Firm employed by: Batture, LLC								
Name	Cliffor	d "Kip" Montero		Years of relevant experience with this employer	1				
Title	Survey	/ Field Crew /Inspector		Years of relevant experience with other employer(s)	6				
Degree(s)	/ Years /	Specialization	N/A						
Active regi	stration	number / state / expiration date	N/A						
Year regist	ered	N/A Discipline	N/A						
Contract re	ole(s)/b	rief description of responsibilities	Field	Crew/Survey Technician					
Experience	e dates	Experience and qualifications releva	nt to	the proposed contract; i.e., "designed drainage", "design	ed girders", "designed				
(mm/yy-n	nm/yy)	intersection", etc. Experience dates	should	d cover the years of experience specified in the applicable M	IPR(s).				
				nase I (New Orleans, Louisiana): The Gretna Resilience District Kio					
		parish-owned Resilient Infrastructure and Community Nonstructural Mitigation/Flood Risk Reduction project. Improvements to the park							
		include greater stormwater retention, enhanced entryways, pathways and signage, additional seating and pavilions, and the installation							
_		of a tiered dock that will connect visitors to the water. The improvements include green infrastructure features to increase storage							
08/2019 – 0	08/2020	capacity and improve conveyance of stormwater in an area with a high concentration of repetitively flooded homes and businesses in							
		an area that is primarily LMI. In addition, the canal enhancements include the creation of recreational amenities for biking, walking and							
		interactive community spaces. Batture is performing all H&H modeling (and surveying associated with the modeling), structural							
		engineering, civil site design, stormwater management design, habitat assessments, and some cost estimation for the project. Clifford is							
		performing surveying tasks for this project.							
		RR 101 Little Woods, Group B (FRC) Resilience (New Orleans, Louisiana): Mr. Montero provided resident inspection services for the							
		Little Woods Full Reconstruction project in New Orleans, Louisiana which includes repairs/improvements to sewer, water, and							
05/2021 (22/2022	pavement. This project involves roadway pavement (asphalt, concrete, and composite), concrete sidewalks, driveways, curbs, and ADA Ramps based on storm related damages & constructability concerns. As resident inspector, Mr. Montero reviewed specifications and plans to ensure the project was constructed according to specifications, inspected and monitored all work in progress, verified that							
05/2021 – 0	J2/2U22								
		1 .		• • • • • • • • • • • • • • • • • • • •	•				
		materials on site conform to specifications and drawings, photographed pertinent activities on job sites showing construction details,							
				completed daily logs and attended any required project meetings					
12/2020 -	aracant	_		M005 (New Orleans, Louisiana): Batture is providing topographic	•				
12/2020 – p	Jieseni	surveying for this project to support des surveyor for this project.	ığıı ior	water repairs and related infrastructure improvements in New C	riediis. IVII. IVIOIILEI O IS a				
		Surveyor for this project.							



Firm employed by: Batture, LLC								
Name	Kevin	Dinh, El			Years of relevant experience with this employer	2		
Title	Survey	/ Drafting			Years of relevant experience with other employer(s)	3		
Degree(s) /	/ Years /	Specialization		B.S./	2019/ Civil Engineering			
Active regis	stration	number / state / expira	tion date	EI/ 3	4377/ LA/9-30-2022			
Year regist	ered	2020	Discipline	Civil	Engineering			
Contract ro	ole(s) / b	rief description of respo	nsibilities	Surv	ey/Drafting Technician			
Experience	dates	Experience and qualif	ications releva	nt to	the proposed contract; i.e., "designed drainage", "designe	d girders", "designed		
(mm/yy-m	ım/yy)	intersection", etc. Exp	erience dates	should	d cover the years of experience specified in the applicable MP	PR(s).		
10/2020 – present		St. Anthony Green Streets Resilience Project (New Orleans, Louisiana): Batture, LLC is leading the design team for this project within the Gentilly Resilience District. St. Anthony Green Streets is part of the HUD National Resilience Disaster Competition funded Gentilly Resilience District. The St. Anthony Green Streets project area lies between the London Avenue Canal and St. Anthony Avenue and Robert E Lee Boulevard and Mirabeau Avenue. The priority streets consist of Wildair Drive and Wingate Drive and two parks. The project goal is to improve the resilience of the neighborhood. For the St. Anthony project, there is heavy emphasis on the reduction of subsidence and to better connect the parks to the neighborhood. Batture performed all survey tasks in the project, including providing FFE's for the BCA. Interventions will take place within the street Right of Ways and the two parks. Mr. Dinh is a drafter for this project.						
11/2020 - 0	Leonidas Group C & D (New Orleans, Louisiana): The City of New Orleans Department of Public Works (DPW) is managing numerous Road Enhancement and Reconstruction projects throughout New Orleans. Batture is performing the professional engineering service for the Leonidas Group C & D neighborhood. Tasks for this project include survey, preliminary design, environmental study (if requested), final design, bid and award, construction administration, and inspection/reporting/verification. Mr. Dinh is a surveyor drafter for the project. Sewerage & Water Board Transmission Line TM005 (New Orleans, Louisiana): Batture is providing topographic and right-of-way la							
12/2020 – p	oresent	surveying for this projec	t to support des	ign for	water repairs and related infrastructure improvements in New Orlin accordance with DPW & SWB standards.	•		



Firm employ	red by: The Beta Group, L	.LC							
Name	Alex Jaramillo, PE			Years of relevant experience with this employer	12				
Title	Geotechnical Engineer			Years of relevant experience with other employer(s)	16				
Degree(s) / Years / Specialization				essional Engineer					
Active regist	ration number / state / ex	xpiration date	P.E.	36324/ LA					
Year register	red 1999	Discipline	Civil	Engineering					
Contract role	e(s) / brief description of	responsibilities	Geo	technical Engineer/Technical Manager- Mr. Jaramillo is res	ponsible for overseeing				
		•		all testing performed in field and in lab. His responsibilities include: performing					
			Geotechnical Analyses, ensuring correct testing and quantities are being performed,						
			monitoring testing lab and field personnel, and reviewing all laboratory reports						
Experience d	lates Experience and o	qualifications releva	ant to	the proposed contract; i.e., "designed drainage", "desig	ned girders", "designed				
(mm/yy–mm	·	•		d cover the years of experience specified in the applicable	•				
	Monroe St. Round	Monroe St. Roundabout: Geotechnical Engineer/Technical Manager- Mr. Jaramillo served as the geotechnical Engineer for this project							
06/18-08-18	as well as the techr	as well as the technical manager and was responsible for performing Geotechnical Analyses, ensuring correct testing quantities are							
	being performed, r	being performed, monitoring lab and field personnel, and reviewing all laboratory reports.							
			& Spartan Drive: Geotechnical Engineer/Technical Manager- Mr. Jaramillo served as the						
08/22-06-23	-	geotechnical Engineer for this project as well as the technical manager and was responsible for performing Geotechnical Analyses,							
		ensuring correct testing quantities are being performed, monitoring lab and field personnel, and reviewing all laboratory reports.							
	_ ·	Proposed Roadway Improvement: Geotechnical Engineer/Technical Manager- Mr. Jaramillo served as the geotechnical Engineer for							
12/20-04-21	1	this project as well as the technical manager and was responsible for performing Geotechnical Analyses, ensuring correct testing							
	quantities are bein	quantities are being performed, monitoring lab and field personnel, and reviewing all laboratory reports.							



Firm empl	loyed by:	The Beta Group, LLC									
Name	Hanna	h Jenkins, El			Years of relevant experience with this employer	2					
Title	Geote	chnical Engineer			Years of relevant experience with other employer(s) 0						
Degree(s)	/ Years /	Specialization		B.S./	B.S./ 2022/ Civil Engineering						
Active reg	Active registration number / state / expiration date			E.I. (0035170/ LA						
Year regist	tered	2022	Discipline	N/A							
Contract r	ole(s) / b	rief description of respo	onsibilities	Proj	ect Geotechnical Engineer						
Experience				nt to	nt to the proposed contract; i.e., "designed drainage", "designed girders", "designed						
(mm/yy-n				should	d cover the years of experience specified in the applicable	MPR(s).					
		Ms. Jenkins has worked	for The Beta Gro	oup sir	nce September of 2021. She gained her start as a Geotechnical Ir	tern and worked as such					
		until she graduated in M	lay of 2022 with	a Bacl	helor of Science in Civil Engineering. Ms. Jenkins now serves as a	staff engineer in Beta's					
2021		Geotechnical departmer	nt. She has gaine	ed expe	erience in both field and lab testing and analyses during her time	e at Beta, as well as					
2021		performing a multitude	of analyses inclu	iding D	Deep Foundation Design, Lateral Pile Analyses, Pavement Design	Seepage Analyses,					
		Settlement Analyses, Sh	eet Pile Analyse	s, Slop	e Stability, Time Rate Analyses, and many others. Ms. Jenkins ha	s passed the					
		Fundamentals of Engine	ering and is curr	ently v	working towards her P.E. license.						
00/22 06/2	າ າ	Roundabout at Intersection of Hwy. 11 & Spartan Drive: Project Engineer- Ms. Jenkins served as the project engineer and was									
08/22-06/2	23	responsible for: perform	ing geotechnica	l analy	rses, communication with clients, and completion of Geotechnic	al report.					
05/22.055		Proposed U-Turn: Project Engineer- Ms. Jenkins served as the project engineer and was responsible for: performing geotechnical									
05/23-Ong	oing	analyses, communicatio	analyses, communication with clients, and completion of Geotechnical report.								



Firm empl	oyed by:	The Beta Group, LLC							
Name	Benjan	nin Kimpton		Years of relevant experience with this employer	12				
Title	Geoted	chnical Engineer		Years of relevant experience with other employer(s)	0				
Degree(s)	/ Years /	Specialization	N/A						
Active regi	istration ı	number / state / expiration date	N/A						
Year regist	tered	N/A Discipline	N/A						
Contract ro	ole(s) / bi	rief description of responsibilities	Geo	technical Project Manager-POC for geotechnical aspects of	the project				
Experience (mm/yy-m		intersection", etc. Experience dates	should	the proposed contract; <i>i.e.</i> , "designed drainage", "desigd cover the years of experience specified in the applicable	MPR(s).				
		Mr. Kempton has over 12 years of experresponsible for the following:	ence	with The Beta Group. He currently serves as the Geotechnical pr	roject manager and is				
		 Coordinating logistics, such as st Ensure services provided are tec Monitor that the project goals at Responsible for routine communation Supervise, train and mentor pers Prepare technical reports and er Troubleshoot project issues and conflicts	nanag affing hnical nd qua licatio sonnel asure c	ement of scope, budgets, and work plan and sub consultants ly satisfactory and effective ality objectives are being provided n with client during the project l in company procedures on-time delivery of the reports					
06/18-08/1	.8	responsible for: all geotechnical activitie Crew, preparing reports and ensuring on	Manager- Mr. Kempton served as the Geotechnical Project Manager for this project and was ties, budget, work plan, staffing, sub consultants, communicating with client, supervising Geo on-time delivery.						
08/22-06/2	3	for this project and was responsible for: client, supervising Geo Crew, preparing r	· ·						
12/20-04/2	1		s, bud	Inager- Mr. Kempton served as the Geotechnical Project Manag get, work plan, staffing, sub consultants, communicating with cl delivery.					



17. Firm Experience:

Firm name	Royal Engine	eers and Con	sultants, LLC	Past Perf	Past Performance Evaluation Discipline(s)* R			Road/Bridge/S	Survey/
Project name	DOTD OSBR \	West Metair	ie Ave Bridge			Firm responsibility (prime or sub			Prime
Project number	100134 / 202	22-44	Owner's name	DOTD/Jet	ferson Parish				
Project location	Jefferson Par	rish, LA			Owner's Project Manager Barbara Ostuno			ara Ostuno, PE	
Owner's address, pho	ne, email PO	D Box 94245,	Baton Rouge, LA,	70804, (225)	379-1047 , Ba	rbara.ostuno@la	a.gov		
Services commenced by this firm (mm/yy) 05/23 T				Total consu	Total consultant contract cost (\$1,000's)				\$93.240
Services completed by this firm (mm/yy) Ongoing				Cost of cons	Cost of consultant services provided by this firm (\$1,000's)			(\$1,000's)	\$77.24

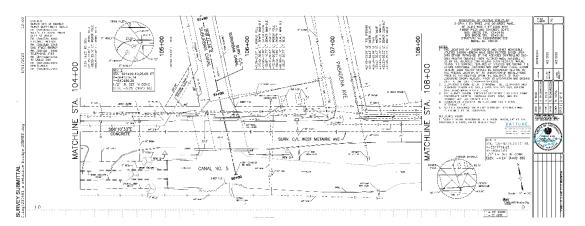
Royal Engineers and Consultants, LLC is providing engineering and related services required for developing plans for the replacement of an existing slab span

bridge at West Metairie Avenue over the South Suburban Canal in Jefferson Parish, which is off the State Highway System.

Royal is managing all aspects of design and client relations, overseeing plan production in accordance with the Off-System Highway Bridge Program Guidelines, leading the hydraulic analysis and design for all viable alternatives for the bridge replacement in accordance with the DOTD Hydraulics Manual, and coordinating survey efforts. Other services to be provided by Royal include, preliminary plan production, , and environmental services including solicitation of views, categorical exclusion clearance, wetland studies, and other information needed for the Environmental Clearance process. Batture, LLC, provided topographic surveying services for the project, with survey deliverables provided in accordance with the OSBR Program Guidelines and the LADOTD Location and Survey Manual.

Royal has completed the survey phase of the project and are currently in the Preliminary Plans phase, working towards the 50% Preliminary design deliverable.

Key Personnel: Katherine Foreman, PE (Design Lead, Project Manager); Carter O'Brien (Assistant Project Manager, Constructability Reviews); Laudun Landry, PE (Structural Design); William Fontenot, PE (QA/QC)



Survey Profile



Current Bridge



Firm name	Royal Engineers and Co	Past Perfo	Past Performance Evaluation Discipline(s)* Road					
Project name	Détente Road Rehabilitat	ion			Firm responsibility (prime or sub?) Prime			
Project number	2015-09-01	Owner's name	Youngsvill	Youngsville, LA				
Project location	Youngsville, LA			Owner's Project Manager Sally Angers				
Owner's address, pho	ne, email 201 Iberia Str	eet, Youngsville, LA	, (337) 856-4	L81, clintsimo	neaux@youngs\	/illela.gov		
Services commenced	by this firm (mm/yy)	06/2015	Total consultant contract cost (\$1,000's)			\$60.36		
Services completed by	ervices completed by this firm (mm/yy) 03/2017				Cost of consultant services provided by this firm (\$1,000's) \$60.360			

Royal was contracted through the City of Youngsville to perform design, bidding and construction management services for the rehabilitation of Détente Road located in Youngsville, Louisiana. An assessment of the roadway was performed to identify the existing conditions and damaged areas requiring reconstruction. During the initial assessment, Royal performed an alternatives analysis to compare three types of rehabilitation: 1) mill & overlay with pavement patching, 2) mill & overlay with a pavement interlayer reinforcement layer, and 3) a complete roadway rebuilding including base replacement. After evaluation, the project will consist of mill & overlay of asphaltic pavement including asphaltic pavement patching. Royal has performed preliminary and final design and the project has been publicly bid and awarded.

Royal held the pre-bid conference for potential bidders to discuss the projects specifics and answered all any contractor's questions. Requests for Information were received, reviewed, answered, and dispersed to all potential bidders. Once bids were received, Royal evaluated all bids and

presented the City an award recommendation.

Royal's responsibilities during the Preconstruction phase consisted of planning and coordination with the general contractor, starting with a Preconstruction meeting with all project associated personnel. This was followed by a technical review of all proposed construction material submittals by the GC to verify as sufficient according to the plans and specs.

Royal performed construction management services which consisted of verifying that all work is performed in accordance with the plans and specifications, review

of the construction schedule with the general contractor and City to minimize any inconvenience to the affected residents, coordination with the contractor and

CTTY OF YOUNGSVILLE
DETENTE ROAD REHABILITATION
STATE HIGHWAY 734
LAFAYETTE PARISH

MAYOR
REN RITTER

CITY CRINCILL

DIVISION 3 - LAWREN MICHEL

DIVISION 4 - LAWREN MICHEL

DIVISION 5 - LAWREN MICHEL

DIVISION 6 - LAWREN MICHEL

DIVISION 7 - MAN THE ROMBING

DIVISION 7 - LAWREN MICHEL

DIVISION 8 - LAWREN MICHEL

DIVISION 9 - LAWREN MIC

testing agencies, general administration of construction contract, review of contractor pay applications, substantial completion walkthroughs with associated punch list, recommendation of final acceptance to the Owner, and construction as-built drawings.

Construction Cost: \$492,739.50 Key Personnel: Beau Tate, PE (Engineer of Record); Katherine Foreman, PE (Design Support)



Firm name	Royal Engineers and Cor	nsultants, LLC	Past Perfo	Past Performance Evaluation Discipline(s)* Road				
Project name	Polly Lane Extension			Firm responsibility (prime or sub?) Prime				
Project number	2015-18	Owner's name	Lafayette	City-Parish Co	nsolidated Gove	rnment		
Project location	Lafayette, LA			Owner's Project Manager Alison Lognion				
Owner's address, pho	ne, email 705 W Univers	sity Ave, Lafayette,	LA 70506 P.3	37.291.8522,	E. alognion@lafa	ayettela.gov		
Services commenced	by this firm (mm/yy)	08/15	Total consultant contract cost (\$1,000's)			\$351		
Services completed by	Services completed by this firm (mm/yy) 11/21				Cost of consultant services provided by this firm (\$1,000's) \$117			

Describe the project including the firm's role and members involved. (Highlight staff to be used in this proposal.)

Royal Engineers and Consultants, LLC ("Royal") was contracted by Lafayette City-Parish Consolidated Government to provide professional engineering design services for the extension and connection of both existing dead-end streets of Polly Lane, inclusive of roadway reconstruction and widening to its existing section to Verot School Road. A small diameter roundabout was also designed and constructed at the intersection of Polly Lane with Gathright Rd as a traffic calming measure to between commercial and residential portions of the street. The approximate length of the new roadway is 1,080 linear feet and the length of

improvements to the existing roadway is 930 linear feet. The roadway extension/connection consists of a 2-lane asphaltic concrete roadway, curb and gutter and grate inlet type drainage systems, reinforced concrete roundabout, concrete box culvert in Issac Verot Coulee Lateral 7, articulating block matting for scour protection, sidewalks, and street lighting. The roundabout is 32 ft diameter reinforced Class A concrete, stained with brick red color. 13" thick concrete reinforced with #4 rebar at 12" on center each was utilized, with lime treated subgrade.

Additional project features include the installation of approximately 1,200 linear feet of an 8" water line to connect service across the coulee. Horizontal Directional Drilling (HDD) was utilized for the coulee crossing. Permitting services for the coulee crossing were also provided, including a water permit from the Department of Health and Hospitals and a 404 permit from the USACE. Royal's

design phase services include all preliminary and final plans, preparation of all necessary right-of-way maps/plats and other governmental staking and inspection authorized on an as-need basis by the owner, opinions of probable construction cost, design calculations, utility coordination, site condition assessment and surveying, permitting, and preparation of bid documents.

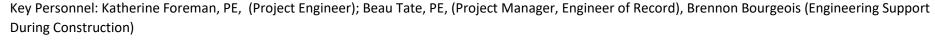
Construction phase services include pre-construction coordination, contractor submittal review and tracking, shop drawing review and approval, RFI management, progress meetings, construction monitoring, quantity tracking, full-time resident inspection, engineering during construction, preliminary and final walk-through, punch list, substantial completion coordination, completion of record drawings and contractor pay request preparation and coordination.

complex.

Design and construction of the project were divided into several phases to expedite the construction of the road and provide access to a newly built apartment



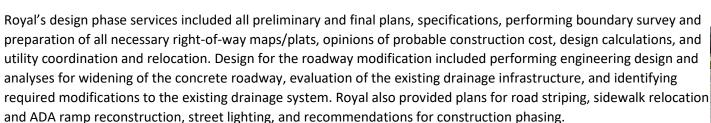






Firm name	Royal Engineers and Co	nsultants, LLC	Past Perfo	Past Performance Evaluation Discipline(s)* Road				
Project name	Camellia—Settlers Trace	Turning Lane		Firm responsibility (prime or sub?) Prim			o?) Prime	
Project number	2017-09	Owner's name	Lafayette	Lafayette Consolidated Government				
Project location	Lafayette, LA			Owner's Project Manager Alison Lognion				
Owner's address, pho	one, email 705 W Univer	sity Ave, Lafayette,	LA 70506 33	7.291.8522, al	lognion@lafayet	tela.gov		
Services commenced	Total consultant contract cost (\$1,000's)			\$116.7				
Services completed by	services completed by this firm (mm/yy) 02/22				Cost of consultant services provided by this firm (\$1,000's) \$59			

Royal was contracted by Lafayette Consolidated Government (LCG) to provide professional engineering design services for the addition of a dedicated right turn lane and a second left turn lane at the intersection of Camellia Boulevard and Settlers Trace Boulevard in Lafayette, Louisiana. Project features included approximately 1200 SY of new concrete pavement and associated base course, 160 LF of new storm drainpipe, 400 SY of concrete sidewalks, 4 new or modified drainage structures, 3 new traffic signal heads, and modifications and improvements to the street lighting system.



Construction phase services included pre-construction coordination, contractor submittal review and tracking, shop drawing review and approval, RFI management, on-site progress meetings, construction monitoring, engineering during construction, preliminary and final walk through, punch list, substantial completion coordination, completion of record drawings and contractor pay request and change order preparation. Royal also provided Resident Inspection services throughout the duration of construction.

Boundary surveying services for the project were sub-consulted to T. Baker Smith, LLC. Upon completion of Preliminary Plans and the Plan-In-Hand meeting, Royal determined through coordination with the LCG Traffic

Department that the new right turn lane and relocated sidewalk could be constructed within the existing Camellia Boulevard right-of-way by reducing the lane widths at the location of the new turn lane from 12 ft to 11 ft, thereby eliminating any need for right-of-way acquisition.







Key Personnel: Katherine Foreman, Beau Tate, Shaun Tynes, Brennon Bourgeois, Billy Fontenot, Carter O'Brien

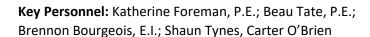


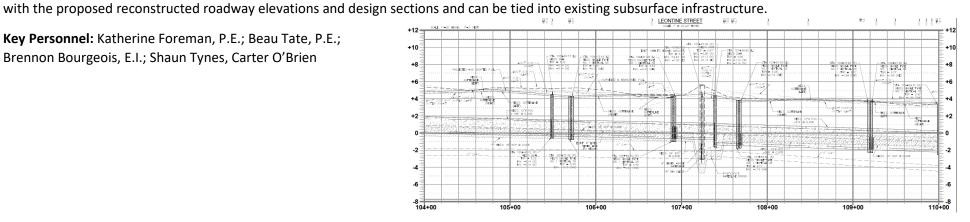
Firm name	Royal En	gineers and Cor	nsultants, LLC	Past Perfo	Past Performance Evaluation Discipline(s)* Road				
Project name	City of No	ew Orleans Stre	et Repair – Leontin	e, Valmont, (Coliseum,	Firm responsibilit) Sub		
	Chestnut								
Project number	2017-15		Owner's name	Stuart Consulting Group (Prime)/City of New Orleans, LA					
Project location	New Orle	ans, LA			Owner's Pro	ject Manager C	Chris Blazo, P.E.		
Owner's address, pho	ne, email	Stuart Consult	ing Group, 1018 Ce	ntral Ave, M	etairie, LA 700	001 504.888.5733			
		chrisb@stuart	consultinggroup.co	m					
Services commenced	n (mm/yy)	04/18	Fotal consultant contract cost (\$1,000's)				\$185		
Services completed by	ervices completed by this firm (mm/yy) 10/20					Cost of consultant services provided by this firm (\$1,000's) \$185			

Royal was subcontracted by Stuart Consulting Group, Inc. (SCG) to provide Engineering Design and Construction Administration Services for the City of New Orleans for roadway enhancement and full reconstruction of streets and utilities in a portion of the Uptown neighborhood of New Orleans, Louisiana. The project area includes Camp Street (from Valmont St. to Jefferson Ave.), Leontine Street (from Magazine St. to Prytania St.), Valmont Street (from Magazine St.

to Prytania St.), Coliseum Street (from Valmont St. to Leontine St.), and Chestnut Street (from Valmont St. to Jefferson Ave.). Royal's scope of services on the project includes mainline stormwater drainage design, potable water line replacement design, and sanitary sewer line replacement design all in accordance with New Orleans Department of Public Works and New Orleans Sewerage and Water Board requirements.

Royal's Engineering Design services included performing drainage analyses in accordance with City of New Orleans and DOTD requirements, determining proposed alignments and elevations of proposed sewer and water lines in compliance with required clearances with other utilities, preparing AutoCAD drawings for Preliminary and Final Plans, providing quantity takeoffs for cost estimating, and attendance at design kickoff meeting, progress meetings, and Plan-in-Hand meeting. Completion of the project design plans required close coordination and teamwork with the prime consultant and the City of New Orleans to ensure the proposed subsurface infrastructure designs agree









Firm Name	Neel-Schaffer, Inc.				Past Performance Evaluation Discipline(s)* Road				d	
Project name	Mandeville Bypass Tra	affic Study, Line 8	k Grade, Environn	nental Assessment, and D	Design Firm responsibility (prime o			rime or sub?)	Sub	
Project number	N/A		Owner's name	St. Tammany Parish						
Project location	Mandeville, LA				Owner's Project Manager Laura B. Gatlin, P			atlin, PMP		
Owner's addres	s, phone, email	620 N Tyler Stree	t, Covington, LA 7	0434, Phone: 985.898	.2552,	Email: lcbeach@stpgc	ov.org			
Services commenced by this firm (mm/yy) 07/15				Total consultant contract cost (\$1,000's)				\$2,	000	
Services comple	ted by this firm (mm/y	Ongoing	Cost of consultant services provided by this firm (\$1,000's)					\$45	50	

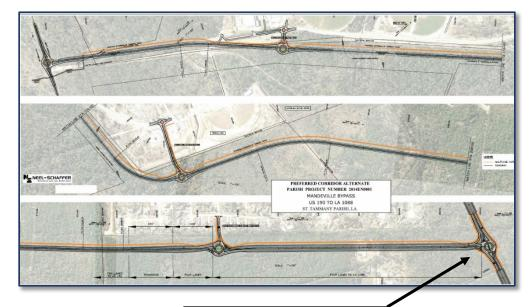
The Mandeville Bypass will provide a new 3-mile median section roadway with integral bike bath connecting LA 1088 near its interchange with I-12 and US 190 near Fontainebleau Park. It will also provide multiple entrances to Pelican Park, a major recreation facility serving west St. Tammany Parish.

Neel-Schaffer is managing the public involvement, developing traffic forecasts, providing traffic analysis, completing the preliminary and final roadway plans, traffic control design, utility coordination, construction cost estimates, and construction support. The project includes roundabout intersections at connecting state routes as well as a pedestrian and bicycle path integral with the route design. Neel-Schaffer is also leading the environmental planning for the project as well as permitting as may be required.

Challenge: Pipeline conflicts

Solution: NSI coordinated closely with pipeline owners, assisted with locating lines and depths in the field and based on map data and provided revisions to drainage design to provide the necessary cover. The final roadside drainage included concrete lined ditches over the pipelines.

Key Personnel: Dishili Young, Mai Nguyen, Chance Shuckrow, Scott Andrepont (L&G Engineering)







Firm name	Neel-Schaffer, Inc	С.			Past Performance Evaluation Category(ies)* Road					
Project name	LA 1026 (Juban R	d) Widening	(I-12 to	US 190)			ıb?) Prime			
Project	Project H.004634 Owner's nan					me Livingston Parish / DOTD				
number										
Project location	Livingston Pari	sh, LA			Owner's Project Manager Peggy Paine,			Peggy Paine, P	.E.	
Owner's address	ss, phone, email	P.O. Box 942	245, Bato	n Rouge	, LA 7080	4; (225) 379-1	.065; peggy.pain	ie@la.gov		
Services commenced by this firm (mm/yy) 08/12 Total					Total consultant contract cost (\$1,000's)				\$877	
Services comple	ervices completed by this firm (mm/yy) 03/19 Cos				Cost of consultant services provided by this firm (\$1,000's)			m (\$1,000's)	\$877	

Neel-Schaffer, Inc. (NSI) was selected as prime consultant to complete the preliminary and final roadway plans, hydraulic analysis and design, construction cost estimates, and construction support. The project will widen existing LA 1026 (Juban Road) from an existing two-lane road with side ditches to a 4-lane Blvd with storm sewer drainage, roadside ditches and a combination of both along select segments of the roadway. The proposed improvements include major cross drain extensions and 10-foot side paths on both sides of the roadway corridor. The intersection of La 1026 (Juban Road)/US 190 (Florida Blvd) will be improved with a roundabout in this project. This project will commence at the intersection of LA 1026 (Juban Road) and the I-12 north interchange ramps and continue to the intersection of LA 1026 (Juban Road) and US 190 (Florida Blvd) and end approximately 2,000 feet east and west along US 190 (Florida Blvd) from the intersection of LA 1026 (Juban Road). The various Tasks performed under this Stage 3 Design Contract are as follows:

Part I: Surveying Services Part II: R/W Acquisition and Utility Relocation Part III: Preliminary Plans

Part IV: Final Plans Part VI: Inspection Services Part VII: Construction Proposal

Key Personnel: Dishili Young (project manager/engineer of record),





Firm name	Neel-Schaffer, Ir	ıc.			Past Performance Evaluation Category(ies)* Ro			Road		
Project name	I-20: LA 544 Ove	rpass Repla	cement			Firm responsibility (prime or sub?) Prime				
Project	H.010616		Owner's r	name	LADOTE)				
number										
Project location	Lincoln Parish	ı, LA				Owner's Pro	ject Manager	Jacol	o Fusilier, P.	.E.
Owner's address	ss, phone, email	P.O. Box 94	1245, Bator	Rouge	e, LA 7080	1 ; (225) 379-1	.065; peggy.pair	ne@la.	gov	
Services commenced by this firm (mm/yy) 02/20 To				Total	otal consultant contract cost (\$1,000's)					\$1,064
Services comple	Services completed by this firm (mm/yy) Ongoing Co			Cost	ost of consultant services provided by this firm (\$1,000's)			1,000's)	\$990	

Neel-Schaffer is currently working on the 95% final plans for this project. NSI is responsible for providing the preliminary and final roadway plans, traffic control design QA/QC, TMP QA/QC, Sequence of Construction, hydraulic analysis and design, and construction cost estimates.. This project will replace the LA 544 Overpass diamond interchange with a roundabout diamond interchange. The project includes a new bridge over I-20, roadway widening (from two to four lanes), sidewalks and four multilane roundabouts. The four roundabouts will be constructed with locations as follows: on LA 544 at the I-20 entrance/exit ramp intersections and on LA 544 at its intersections with the frontage roads (Woodward Avenue & S. Service Road). The bridge design and retaining wall design will be completed by DOTD.

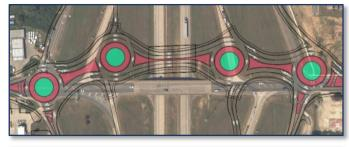


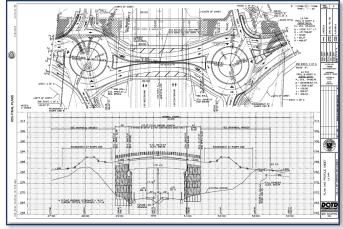
- 1. Large grade changes required along ramps without impacts to the gores.
- 2. Structural design by DOTD while roadway design is completed by consultants.

Solutions:

- 1.NSI provided for a variation in the ramp design speed (between the ramp proper and terminal) which provided ramp vertical alignments that met the design requirements but prevented changes in access that might require an IMR.
- 2. NSI completed the design in close coordination with DOTD early on and continually during the design process. NSI proposed alignments minimized the construction phasing for retainage walls, provided

for interstate clearances which would allow for future interstate widening and simplified the bridge design effort for DOTD while minimizing impacts. NSI and DOTD are working as one team to successfully complete the project.





Key Personnel: Jerry Trumps, Dishili Young,



Firm name	Batture, LLC	•			Past Performance Evaluation Discipline(s)* Survey			
Project name	LA SAFE Gretna Resilience	District Kickstart Phas	se I	Firm responsibility (prime or sub?)			Sub	
Project number		Owner's name	City of Gretna / Waggonner & Ball (Prime)					
Project location	Gretna, LA			Owner's Project Manager Amelia Pellegrin				
Owner's address, pho	ne, email (504) 524-5308,	andy@wbae	.com					
Services commenced	Total consultant contract cost (\$1,000's)				unknown			
Services completed by	Cost of consultant services provided by this firm (\$1,000's) 180			180				

The Gretna Resilience District Kickstart is a parish-owned Resilient Infrastructure and Community Nonstructural Mitigation/Flood Risk Reduction project. This phase of the project focuses on Gretna City Park, an existing public space that occupies nearly 100 acres in the center of the City of Gretna. The existing amenities are focused primarily on passive use with lots of open space, an existing retention pond, forested areas, and some pathways connection to limited parking areas. Aside from the primary goal of the project, which is to address localized flooding and repetitive loss in the district, other goals include: improving access to the park and connectivity into its interior, introduce more active programming elements, provide landmarks and destinations within the park, provide additional parking, repair existing structure on site such as the outfall weir on Claire Ave, designate pedestrian routes through the park with the use of trails, expand and enhance the existing pond system, improve water quality within the park and district to provide a healthier habitat for local wildlife, and introduce interpretive signage to educate the public about water quality and green infrastructure.

Waggonner & Ball Architecture/Environment (WBAE) (the project architects) worked with the City of Gretna on an 8-week programming/scenario planning phase prior to beginning design on the Gretna Park Resiliency Improvements project. Once this initial phase was complete Batture worked directly with WBAE and the project landscape architect (Carbo Landscape Architecture) for the design phase. Batture was responsible for all H&H modeling (and surveying associated with the modeling); structural engineering of the renovation weir structure platform, proposed overflow weir structures for the expanded lagoon system, and new event pavilion; civil site design and grading; stormwater management design; habitat assessments; sedimentation and erosion control; and some cost estimation for the project.

Key Personnel: Robert Mora, PE, PLS; Roderick Richardson



Firm name	Batture,	LLC		Past Performance Evaluation Discipline(s)* Survey					
Project name	Mid-Breto	n Sediment Dive	rsion		Firm responsibility (prime or sub?) Sub				Sub
Project number			Owner's name	CPRA					
Project location	Plaquemir	nes Parish, LA		Owner's Project Manager unknown					
Owner's address, pho	ne, email	Stantec, Dan Gr	andel, 504-322-3050	ext 109, dan.	grandel@stant	ec.com			
Services commenced by this firm (mm/yy) 03/19			Total consultant contract cost (\$1,000's)				unknown		
Services completed by	ervices completed by this firm (mm/yy) 06/3		06/19	Cost of consultant services provided by this firm (\$1,000's)			(\$1,000's)	150	

The Mid-Breton Sediment Diversion Project is located on the east side of the Mississippi River near river mile 68 above Head of Passes (AHP). The intent of the project is to capture sediment laden water from the Mississippi River and then convey that captured water and sediment to the Breton Sound Basin. Stantec is providing programming, design, and construction administration for the design and construction of the Mid Breton Sediment Diversion Project. Batture LLC provided topographic & right-of-way surveying for a portion of LA Hwy 39 in support of the project in accordance with DOTD drawing standards.

Key Personnel: Robert Mora, PE, PLS; Roderick Richardson



Firm name	Batture, LLC	Past Performance Evaluation Discipline(s)* Survey						
Project name	Stage O/Phase I and Stage Boulevard at US 90/Jeffer	ts: Causeway	Firm responsibility (prime or sub?) Sub			Sub		
Project number	Owner's name New Orleans Region				nning Commission	า (Agen	ncy)	
Project location	Jefferson Parish, LA		Owner's Project Manager unknown					
Owner's address, pho	ne, email Jeffrey W. Roe	sel, 504-483-8500, jroe	esel@norpc.o	rg				
Services commenced by this firm (mm/yy) 03/19 T			Total consultant contract cost (\$1,000's)				unknown	
Services completed by this firm (mm/yy) 08/20 Co			Cost of consultant services provided by this firm (\$1,000's) 1			152.87		

Batture, LLC assisted Design Engineering, Inc. in generating the Stage 0/Stage 1 report for the improvement of the Causeway Boulevard/Jefferson Highway interchange to accommodate additional traffic from the Ochsner Hospital expansion. The Stage 0 identified various alternatives and potential utilities, environmental constraints, or other issues that could influence the concept's feasibility, timing, and impact on the physical, natural, and human environment. Batture produced the "Environmental Impacts" report section, including DOTD's Stage 0 Environmental Checklist.

In Phase II, Batture provided environmental and surveying services including right-of-way surveying and identified any conflicting issues present for the revised Stage 0 and Phase 1. Building on information gathered in Phase I of this project, Batture provided a revised Stage 0 Environmental Checklist/Narrative, Phase I Environmental Site Assessment, Preliminary Environmental Assessment, FONSI, and Stage I Report.

Key Personnel: Robert Mora, PE, PLS; Roderick Richardson



Firm name	The Beta Group	Past Perfo	Past Performance Evaluation Discipline(s)* Geotech			echnical	
Project name	Monroe St. Roundabout				Firm responsible	ility (prime c	or sub?) Sub
Project		Owner's name	Meyer	Engineers			<u>.</u>
number							
Project location	Mandeville, Louisiana	•	•	Owner's Pro	ject Manager	David Dupi	re, P.E.
Owner's addres	ss, phone, email 4937 Hea	rst St., Suite 1B N	letairie, LA	70001- 504-88	35-9892		
Services commenced by this firm (mm/yy) 06/2018 Total			l consultant	contract cost	(\$1,000's)		Unknown
Services completed by this firm (mm/yy) 08/2018 Cost of co				nt services pr	ovided by this fir	m (\$1,000's)) \$13.6K

Project Description: This project consists of constructing a new Roundabout, installing 12 in. to 54 in. diameter subsurface drainage pipes at a maximum invert of 7 ft. below the existing ground surface, and installing new 30 ft. tall light poles at Monroe St. and E. Causeway Approach in Mandeville, Louisiana.

Services Provided: The subsurface exploration consisted of ten undisturbed soil test borings performed in July of 2018. The locations of the borings were in the field by a TBG representative by making measurements from known site features based on a site plan provided by Myer Engineers. The soil test borings were drilled utilizing a truck mounted drill rig at the designated locations. Undisturbed sampling was performed continuously in the upper 10 ft. and on 5 ft. centers thereafter, with a 3 in. diameter thin-walled tube sampler. Representative samples were removed from the tubes and placed in moisture-proof containers for laboratory testing.

Testing and Analyses: Atterberg Limits, Unconfined Compression Tests, Natural Moisture Content, Percent Passing #200 Sieve, Unit Weight Determination, Deep Foundation, estimated Settlement, and Bedding, backfill, and Pavement Recommendations.

Key Personnel: Alex Jeramillo, PE; Benjamin Kempton



Firm name	The Beta Group				F	Past Performance Evaluation Discipline(s)* Geotechn				Geotechnical	
Project name	Roundabout at Intersection of Hwy. 11 & Spartan Driv				an Drive	ve Firm responsibility (prime or sub?) Sub				Sub	
Project number	r Owner's name Mey				Meyer I	Engineers					
Project location	Project location Slidell, Louisiana					Owner's Project Manager Mark Schutt, P.E.					
Owner's address	ss, pl	none, email	4937 Hear	st St., Suite	1B Met	airie, LA 7	70001- 504-88	35-9892			
Services commenced by this firm (mm/yy) 08/2022 Total of				Total co	otal consultant contract cost (\$1,000's)			Ur	known		
Services completed by this firm (mm/yy) 06/2023 Cost o				Cost of	consultar	nt services pro	ovided by this fir	m (\$1,0	000's) \$1	0.9K	

Project description: This project will consist of constructing a new Roundabout, located at the intersection of Hwy. 11 and Spartan Drive, in Slidell Louisiana. This Roundabout will include numerous streetlights, various drainage structures, and a landscape wall at the center of the Roundabout. The roadway along Spartan Drive will be constructed with flexible pavement.

Services provided: The subsurface exploration consisted of seven undisturbed soil test borings performed in August of 2022. The soil test borings were located in the field by a TBG representative by making measurements from known site features based on a site plan provided by Meyer Engineers. The soil test borings were drilled utilizing a truck mounted drill rig at the designated locations. Undisturbed sampling was performed continuously in the upper 10 ft. and on 5 ft. centers thereafter, with a 3 in. diameter thin-walled tube sampler. Representative samples were removed from the tubes and placed in moisture-proof containers for laboratory testing.

Testing and Analyses: Atterberg Limits, Unconfined Compression Tests, Natural Moisture Content, Percent Passing #200 Sieve, Unit Weight Determination, Pavement Design Recommendations

Key Personnel: Alex Jeramillo, PE; Benjamin Kempton, Hanna Jenkins, E.I.



Firm name	The Beta Group				Past Performance Evaluation Discipline(s)* Geotechn				Geotechnical	
Project name	Proposed Roadway Improvement, Isabel Swamp				p Rd Firm responsibility (prime or sub			ime or sub?)	Sub	
Project number	er Owner's name				Kyle & /	Associates, LL	С			
Project location	n Bush, Louisiana				Owner's Project Manager James E. Powel			E. Powell, P.I	E., P.L.S.	
Owner's addres	ss, phone, email	638 Villag	e Lane Nort	th Mand	eville, LA	70471- 985-7	27-9377			
Services commenced by this firm (mm/yy) 12/2020 Total			Total co	al consultant contract cost (\$1,000's)			Un	known		
Services completed by this firm (mm/yy) 04/2021 Cost of				Cost of	consulta	nt services pro	ovided by this fir	m (\$1,0	000's) 16H	K

Project description: The project will consist of improving Isabel Swamp Rd., in Bush, Louisiana. The project will begin at LA-40 and will extend north approximately two (2) miles to the Washington Parish and St. Tammany Parish line.

Services provided: The subsurface exploration consisted of twenty-six (26) undisturbed soil test borings performed in December of 2020 at the referenced site. The soil test boring locations were located in the field by a TBG representative based on a site plan provided by Kyle Associates, LLC. The soil test borings were drilled utilizing a truck mounted drill rig at the designated locations. Undisturbed sampling was performed continuously in the upper 10 ft. and on 5 ft. centers thereafter, with a 3-inch diameter thin-walled tube sampler. Representative samples were removed from the tubes and placed in moisture-proof containers for laboratory testing.

Testing and Analyses: Atterberg Limits, Unconfined Compression Tests, Natural Moisture Content, Unit Weight Determination, Percent Passing #200 Sieve, Soil Bearing Capacity, Estimated Settlement, Bedding and Backfill Recommendations, and Pavement Design Recommendations.

Key Personnel: Alex Jeramillo, PE; Benjamin Kempton



18. Approach and Methodology:

Project Information

The purpose of this project is to construct a roundabout at the intersection of Civic Center Boulevard and Valhi Boulevard, in Houma, Louisiana.

Teaming Approach

Our Team consists of a diverse team of professionals with extensive experience delivering roadway and various other project types for the LADOTD, for TPCG, and other clients throughout the state. Royal Engineers and Consultants, LLC (Royal) will lead the Team providing project management, roadway design, hydraulic design, and overall QA-QC for the project. We will leverage the immense transportation design experience of Neel-Schaffer, Inc. (NSI) to provide engineering support and participate in QA-QC reviews. Batture, LLC (Batture) will provide topographic surveying, boundary survey, and right-of-way map services. The Beta Group (Beta) will perform Geotechnical Services to investigate subsurface conditions and provide pavement recommendations for the project.

Project Kick-off

Upon Notice of Award (NOA), Royal will be ready to mobilize and initiate design services. We will start by submitting our QA/QC Plan within 10 days of NOA and proceeding to prepare an initial project schedule. We will coordinate with the DOTD Project Manager to schedule an in-person design kickoff meeting, which will include a site visit with DOTD, TPCG, utility companies, NSI, Batture, and Beta present to clarify the project limits and to identify any potential design concerns. Topics of discussion at the kickoff meeting will include:

- Request from TPCG any existing project information such as:
 - Valhi Blvd. and Civic Center Blvd. design or as-built drawings
 - o Drainage Maps
 - Stage 0 Feasibility Analysis, including traffic counts
- Whether TPCG wants to complete the widening of the Valhi Blvd to a 4-lane roadway on the East approach to the project.
- Whether a public meeting will be necessary to address local concerns including pedestrian accessibility and safety for the roundabout. Royal can provide assistance to local officials to mitigate public response and provide exhibits for the meeting for ease of viewing. Any special requirements or requests TPCG has for the project.

Before proceeding with design development, Royal will prepare a Project Design Criteria Report to serve as the basis for design and deliverables.

Preliminary Design

Immediately following the design kickoff meeting, Royal will engage Batture to perform the topographic survey and prepare a drainage map. The survey will be performed in accordance with the current edition of the DOTD Location and Survey Manual using the Louisiana State Plane Coordinate System. The survey extents will extend a minimum 10 ft beyond the apparent R/W of Civil Center Blvd and Valhi Blvd and will be extended to capture the entire extents of the projected project footprint, unless determined otherwise at the design kickoff meeting. In accordance with the project solicitation, the topographic survey will include the establishment of referenced iron rods as necessary, location and establishment of ownership of utilities, and coordination with the DOTD Location and Survey Administrator as required. The topographic survey will capture standard topographic features as well as locations and elevations of all pertinent features within the project extents such as: apparent existing R/W, sidewalks, drainage inlets, top of casting/covers for utilities, ditches/swales, driveways, edges of road and shoulders, fences, trees, landscaping, mailboxes, street signs, buildings near the road, and other permanent structures. Royal will also request authorization from DOTD for Batture to initiate Title Takeoff services at the onset of the project.



The topographic survey will be used to produce the 30% Preliminary Plans, which will include a title sheet, proposed typical section, and plan/profile sheets showing the topographical survey of existing conditions.

Royal will also engage Beta following the design Kickoff meeting to develop a Geotechnical Investigation Plan. Upon approval of the plan, Beta will begin their investigation. The roundabout design development will continue while the 30% plans are in review by DOTD. NSI will be involved early and throughout design development to provide valuable insight to optimize the design and constructability of the project. Road design will be in accordance with the LADOTD Road Design Manual, in particular Chapter 6.9 Roundabout Design. Drainage design for the project is anticipated to consist of curb inlets and storm drains to match and tie-in with the existing system and will aim to maintain existing drainage patterns to the extent practical. All drainage analysis and design will be in accordance with the 2011 LA DOTD Hydraulics Manual. Sidewalks and driveways will be designed in accordance with the criteria established by the Project Design Criteria Report, while prioritizing pedestrian safety, minimizing R/W acquisition, and satisfying all requirements of section 5.6 of the Road Design Manual, current ADA requirements, LADOTD Standard Plans, and the criteria prescribed in 23 CFR 625, Design Standards for Highways.

The 60% Preliminary plan set will address any comments from DOTD and TPCG and build upon the 30% plans with the addition of horizontal and vertical alignment of the proposed sidewalk, geometric details, cross sections, and drainage plan/profile sheets if deemed applicable. At this stage, utility relocation recommendations will be developed, and a Preliminary Design Report will also be submitted. Following completion and review of 60% Preliminary plans, authorization for TBS to perform the Property Survey and start R/W Map services will be requested from the DOTD Project Manager. All Property Survey and R/W Map services will be performed in accordance with DOTD's Location and Survey Manual Addendum A.

The 90% Preliminary plans will incorporate any comments from the previous design stage and additionally include summary sheets with tables and suggested sequence of construction. A draft of the Final Design Report will be submitted along with the Preliminary Cost Estimate and QA/QC Checklist. Royal will address comments from the 90% Preliminary review and submit/distribute 95% Preliminary plans prior to the Plan-In-Hand (PIH) meeting.

If necessary, 100% Preliminary plans and the finalized Final Design Report will be submitted to address comments from the PIH meeting.

All required Preliminary Design deliverables will be in accordance with the LADOTD Project Delivery Manual, Electronic Deliverables requirements, and the LADOTD CAD Standards.

Final Design

Upon receiving environmental clearance and notice to proceed for final plans, Royal will prepare and submit 60% Final plans. The Base R/W Map will also be submitted for the Joint Review. A Revised Design Report will also be provided if one or more design criteria is changed from the Final Design Report.

Following the Joint Review, the Final R/W Maps will be prepared and submitted for LADOTD to use in acquisition of right-of-way needed to construct the proposed roundabout.

The 95% Advanced Check Prints (ACP) will then be produced, incorporating all comments from the previous review. At this stage, the design will consist of a complete plan set which will have sufficient detail for construction. The ACP drawings will be accompanied by a completed QA/QC checklist, Special Provisions, and a Revised Design Report, if applicable.

The 98% Final plans will incorporate comments from the previous review, complete with a copy of all design computations used in developing the pay quantities and the drainage design data for culverts and storm sewers, as applicable, Constructability Review Form, final QA/QC checklist, and Contract Time Worksheet,



PRR Form, and SWPPP. Site-specific erosion and sediment control plans and a SWPPP will be prepared in accordance with the LA DOTD Erosion Control Guidelines. The 98% Final plans will be reviewed to ensure all comments have been incorporated and to assure quality before production of final, stamped plans.

The 100% Final plans will consist of the final, signed and stamped design drawings, ready to be used for letting and construction.

All required Final Design documents will be delivered in accordance with the schedule set forth by the DOTD Project Manager and will be in accordance with the LADOTD Project Delivery Manual, Electronic Deliverables Requirements, LADOTD CAD Standards, and all other size, formatting, and quality standards adopted by DOTD.

Construction Support

Once the project proceeds to construction, Royal will remain ready to provide as-needed engineering support throughout the duration of construction. We understand this will include reviewing and addressing all RFIs concerning plan & specification clarifications, providing construction on-call support, assisting DOTD with meetings upon request, and delivering requested minor design changes and corrections. Royal routinely provides engineering support during construction for our design projects, and additionally frequently provides additional services such as resident inspection and complete construction management services. As such, we are equipped to provide the required support and respond to all requests in a timely manner.

Team Performance History

Royal has a unique relationship with TPCG, providing on-site project management to support the reconstruction of Parish infrastructure following Hurricane Ida. Additionally, Royal has excellent, long-standing relationships with Batture and Beta, working together to deliver roadway, bridge replacement, and other project types throughout the South Louisiana region. Royal and NSI are currently working together on a team designing and constructing the Mid-Baritaria Sediment Diversion, a multi-billion dollar project crucial to the preservation of coastal Louisiana. NSI's insight from the successful



Aerial View of Project Area

completion of the LA 1026 (Juban Rd) Widening (I-12 to US 190) H.004634 project and numerous other roundabout and roadway projects will be instrumental in the successful design of the Civic Center Blvd and Valhi Blvd roundabout project. NSI has been providing engineering services for DOTD and for every major municipality in the State of Louisiana for over 35 years. NSI's most recent DOTD road design rating for a project was a 4.6 out of 5.0, which reflects NSI's understanding of DOTD's policies and procedures. Our Team's combined expertise in delivering successful roadway projects for DOTD and other clients demonstrates our ability to provide TPCG with the design services needed for this project.

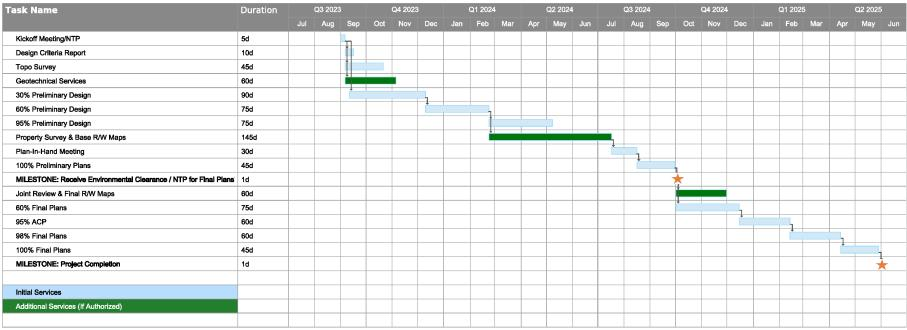
Capacity to Deliver

The normal workload for Royal is 30-50 concurrent, ongoing projects, each with project resource capacities easily being met. The program execution team presented herein is poised to begin work and is supported by a combined staff of over 40+ people. As such, we offer our assurance that we can and will provide the professional services required by the project advertisement immediately upon request. We have proven the capacity to scale and mobilize sufficient resources. As a small business delivering large-scale work, our resourcing strategy includes weekly measurement (and as needed, adjustment) of project commitments,



available resources, and the resulting project task assignments. All project delivery plans target ahead-of-schedule milestones to accommodate resource adaptability needs. A schedule summarizing Royal's plan to complete the project ahead of the 730 day estimated project duration is provided below.

Contract No. 4400027210 State Project No. H.012859.5 Entity Contract for Civic Center Blvd @ Valhi Blvd



Depicted schedule is typical; exact schedule to be determined upon award.



19. Workload:

For all contracts where a firm on the team is a prime consultant or sub-consultant and where a) the consultant selection was made by DOTD, and b) a contract was executed by the consultant and the contracting entity by the date the advertisement for this proposal was posted, list all work meeting the following criteria:

- 1) one of the team's firms is responsible for the performance of the work;
- 2) authorization to perform the work has been provided, as provided in the contract between the consultant and the contracting entity;
- 3) the work has not yet been performed and invoiced; and
- 4) the work is not currently suspended for an indefinite period of time.

For indefinite delivery/indefinite quantity (IDIQ) contracts, list open Task Orders individually.

List only the portion of the fees attributable to firms on the team.

Firm(s)	Past Performance			Remaining Unpaid	
ALL FIRMS MUST BE	Evaluation	Contract Number and State	Project Name	Balance**	
REPRESENTED IN THIS	Discipline(s) *	Project Number	r roject Name		
TABLE					
Royal	Road, Bridge	4400024593/H.015009.5	DOTD OSBR West Metairie Ave Bridge	\$93,240.00	
Royal	CE&I	4400024438/H.010673	Harvey Tunnel Rehabilitation	\$728,551.00	
The Beta Group	CE&I/OV	H.013114.6	Southern University Erosion & Road Improvement	\$406.00	
The Beta Group	CE&I/OV	H.009471	Belle Chasse Bridge & Tunnel Replacement Project	\$279.00	
The Beta Group	CE&I/OV	H.013866	I-12:LA21 to US 190	\$74.00	
The Beta Group	CE&I/OV	H.014097	LA 3021 (LA 39 - US 90)	\$1,800.00	
Batture, LLC	Survey	4400024593 / H.015009	West Metairie Bridge Over South Suburban Canal	\$16,000	
Neel-Schaffer, Inc.	Planning	SPN 736-99-1548	Travel Demand Model Support Services Statewide (PRIME)	\$56,237	
Neel-Schaffer, Inc.	ITS	440005459, H.004780.5 Kansas Lane Connector		\$5,644	
Neer-Schaffer, Ilic.		EWL No. 6, H.004780.5	Railsas Laile Collifector	\$3,044	
Neel-Schaffer, Inc.	Traffic	4400010428 S.A. 4,	Kansas Lane - Garrett Road Connector and I-20	\$3,501	
Neer-Schaffer, Inc.		H.004774; H.007300.6	Improvements (SUB)	\$5,501	
Neel-Schaffer, Inc.	ITS	4400010428 EWL #3;	Kansas Lane - Garrett Road Connector and I-20	\$4,292	
Neer-schaffer, file.		H.004774.5, H.007300	Improvements (SUB)	74,292	
Neel-Schaffer, Inc.	Road	4400013850, H.009290.5	LSU Lab School SRTS Project	\$15,000	
Neel-Schaffer, Inc.	Planning	4400015733, H.972374.1	Local Public Agency Documented Planning Process,	\$230,393	
		·	Statewide	·	
Neel-Schaffer, Inc.	Road	4400017293, H.010616	I-20: LA 544 Overpass Replacement	\$26,300	
Neel-Schaffer, Inc.	ITS	4400016364, H.013256.6	ITS: I-10 ITS Scott to Lake Charles Technical Support	\$16,987	
·		·	Services During Construction		
Neel-Schaffer, Inc.	ITS	4400016364, H.011504.5	Alexandria ITS Phase 2	\$110,300	
Neel-Schaffer, Inc.	ITS	4400016364, H.015136.1	Northshore Regional ITS Architecture Update	\$46,568	



Neel-Schaffer, Inc.	Traffic	44-17438, H.013284	MRB South GBR: LA 1 to LA 30 Connector, Ascension, EBR, Iberville & WBR	\$21,269
Neel-Schaffer, Inc.	Traffic	4400013850, H.013622.5	LRSP Ardenwood Dr. Road Diet	\$6,454
Neel-Schaffer, Inc.	Traffic	4400018271, H.014746.1	LA 383 Corridor Study	\$16,933
Neel-Schaffer, Inc.	Planning	4400018271, H.014746.1	LA 383 Corridor Study	\$106,675
Neel-Schaffer, Inc.	Safety	440023689, H.015148.5	District 03 Safety Investment Plan	\$251,493
Neel-Schaffer, Inc.	Planning	4400021094	Update Statewide Transportation Plan and Travel Demand Model	\$316,294
Neel-Schaffer, Inc.	Safety	4400023689, H.015227.5	US 61 @ Victoria Dr. Ped Crossing	\$89,897
Neel-Schaffer, Inc.	Traffic	4400026458, H.014710.5	Cedar Street Ext. to LA 22 and Roundabout	\$169,073
Neel-Schaffer, Inc.	Road	4400013850, H.015011.5	Local Rd. Striping & Signing (Ascension)	\$3,759

(Add rows as needed) DO NOT SUM




^{*} The **only** past performance evaluation disciplines to be used are: Road, Bridge, Traffic, CE&I/OV, Geotech, Survey, Environmental, Data Collection, Planning, Right-of-Way, CPM, ITS, Appraiser and Other (please specify). If a firm has more than one past performance evaluation discipline for any single project, the firm can use multiple rows to express the remaining unpaid balance per evaluation discipline.

^{**} Round to the nearest dollar. **Do not** round to the nearest thousands. If there are no active contracts with a remaining unpaid balance, place N/A in the Remaining Unpaid Balance column. NOTE: ALL FIRMS MUST BE REPRESENTED IN THIS TABLE. LEAVING THE "REMAINING UNPAID BALANCE" COLUMN BLANK IS NOT ACCEPTABLE.

20. Certifications/Licenses:

If the advertisement requires submission of licenses and/or certificates, include them here. Otherwise, leave this section blank.











Certificate of Completion

presented to

Dishili Young

for completing the

Traffic Engineering Analysis Process & Report Module 1

Location

March 10, 2021 Baton Rouge, Louisiana

Professional Development Hours (PDHs) Awarded: 3



Authorized Instructor





Certificate of Completion

presented to

Dishili Young

for completing the

Traffic Engineering Analysis Process & Report Module 2

March 10, 2021 Location: Baton Rouge, Louisiana Professional Development Hours (PDHs) Awarded: 3



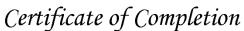
Authorized Instructor



Authorized Instructor



Authorized instructor



presented to

Dishili Young

for completing the

Traffic Engineering Analysis Process & Report Module 3

Location:

March 11, 2021

Baton Rouge, Louisiana

Professional Development Hours (PDHs) Awarded: 3



Authorized Instructor





Authorized instructor







LOUISIANA PROFESSIONAL ENGINEERING & LAND SURVEYING BOARD (LAPELS)

9643 Brookline Avenue, Suite 121 Baton Rouge, LA 70809 Phone (225) 925-6291 www.lapels.com

Ms. Dishili Shawon Young

License/Certificate Type - Number

Expiration Date

PE.0033723 09/30/2024

Status: Active



LOUISIANA PROFESSIONAL ENGINEERING & LAND SURVEYING BOARD (LAPELS)

9643 Brookline Avenue, Suite 121 Baton Rouge, LA 70809 Phone (225) 925-6291

Ms. Mai Xuan Nguyen

License/Certificate Type - Number

Expiration Date

www.lapels.com

PE.0038189 03/31/2024

Status: Active



LOUISIANA PROFESSIONAL ENGINEERING & LAND SURVEYING BOARD (LAPELS)

9643 Brookline Avenue, Suite 121 Baton Rouge, LA 70809 Phone (225) 925-6291 www.lapels.com

Mr. William Chance Shuckrow

License/Certificate Type - Number

Expiration Date

PE.0042746 03/31/2025

Status: Active

OF LOUVE AND A SECOND PROPERTY OF LOUVE AND A SECOND PROPERTY

LOUISIANA PROFESSIONAL ENGINEERING & LAND SURVEYING BOARD

EERING & LAND SURVEYING BOARD (LAPELS) 9643 Brookline Avenue, Suite 121 Baton Rouge, LA 70809 Phone (225) 925-6291

www.lapels.com

Mr. Michael Leon Pugh Jr.

License/Certificate Type - Number

Expiration Date

PE.0030911 03/31/2024

Status: Active



LOUISIANA PROFESSIONAL ENGINEERING & LAND SURVEYING BOARD (LAPELS)

9643 Brookline Avenue, Suite 121 Baton Rouge, LA 70809 Phone (225) 925-6291 www.lapels.com

Mr. Scott Allan Andrepont

License/Certificate Type - Number

Expiration Date

PE.0037107 09/30/2024

Status: Active



LOUISIANA PROFESSIONAL ENGINEERING & LAND SURVEYING BOARD

(LAPELS)

9643 Brookline Avenue, Suite 121 Baton Rouge, LA 70809 Phone (225) 925-6291

www.lapels.com

Mr. Nick Joseph Ferlito Jr.

License/Certificate Type - Number

Expiration Date

PE.0028001

09/30/2023

Status: Active





LOUISIANA PROFESSIONAL ENGINEERING & LAND SURVEYING BOARD (LAPELS)

Baton Rouge, LA 70809 Phone (225) 925-6291

Mr. Alec Carter O'Brien

License/Certificate Type - Number

Expiration Date

www.lapels.com

03/31/2024 PE.0043647

Status: Active



LOUISIANA PROFESSIONAL ENGINEERING & LAND SURVEYING BOARD

> 9643 Brookline Avenue, Suite 121 Baton Rouge, LA 70809 Phone (225) 925-6291 www.lapels.com

Mr. Beau Joseph Tate

License/Certificate Type - Number

Expiration Date

PE.0030990

03/31/2024

Status: Active



LOUISIANA PROFESSIONAL ENGINEERING & LAND SURVEYING BOARD

(LAPELS) 9643 Brookline Avenue, Suite 121 Baton Rouge, LA 70809 Phone (225) 925-6291

www.lapels.com

Mr. William Dean Fontenot Jr.

License/Certificate Type - Number

Expiration Date

PE.0041036

03/31/2025

Status: Active

LOUISIANA PROFESSIONAL

ENGINEERING & LAND SURVEYING BOARD

(LAPELS)

Baton Rouge, LA 70809 Phone (225) 925-6291

LOUISIANA PROFESSIONAL

Baton Rouge, LA 70809

Phone (225) 925-6291

www.lapels.com

9643 Brookline Avenue, Suite 121

Expiration Date

03/31/2025

ENGINEERING & LAND SURVEYING BOARD

www.lapels.com

Mr. Laudun Micheal Landry

Ms. Cassidy D. Melancon

License/Certificate Type - Number

License/Certificate Type - Number

EI.0034626

Status: Active

Expiration Date

PE.0045878

03/31/2024

Status: Active



9643 Brookline Avenue, Suite 121

Baton Rouge, LA 70809 Phone (225) 925-6291 www.lapels.com

LOUISIANA PROFESSIONAL

Mr. Brennan Bourgeois

License/Certificate Type - Number

Expiration Date 03/31/2024

EI.0034935 Status: Active





Batture, LLC

Professional Engineering Firm – EF 0005566
Professional Land Surveying Firm – VF 0000719
Hudson Initiative Certification
Disadvantaged Business Enterprise Certification

Professional Land Surveyor (LA) Robert Mora, PE, PLS, ENV-SP – 05042

ATSSA Traffic Control Technician (LA) Clifford "Kip" Montero (exp. 5/24/2026) Roderick Richardson (exp. 5/24/2026)

ATSSA Traffic Control Supervisor (LA) Clifford "Kip" Montero (exp. 5/25/2026) Roderick Richardson (exp. 5/25/2026)







21. QA/QC Plan:

If the advertisement requires submission of a QA/QC plan, include it here. Otherwise, leave this section blank. If a QA/QC plan is included in this section and was not required by the advertisement, it will be redacted.



22. <u>Sub-consultant information:</u>

If one or more sub-consultants will be used, provide the name, address, point of contact and phone number for each. Otherwise, leave this section blank.

Firm Name (Name must match as registered with Louisiana's Secretary of State)	Address	Point of Contact and email address	Phone Number
The Beta Group Engineering & Construction Services, L.L.C.	1428 ½ Claire Ave. Gretna, LA 70053	Murray D. White mwhite@betagroupgc.com	(504) 227-2273
Batture LLC	5110 Freret Street New Orleans, LA 70115	Robert Mora, Managing Partner bmora@batture-eng.com	504-533-8644 (office) 504-261-7143 (mobile)
Neel-Schaffer, Inc.	10000 Perkins Rowe, Suite G360 Baton Rouge, LA 70810	Nick Ferlito, Jr., PE, PTOE Nick.ferlito@neel-schaffer.com	225-924-0235

(Add rows as needed)



23. Location:

If location is an evaluation criterion for this advertisement and the prime consultant intends to establish a local presence, describe the plan for doing so. Otherwise, leave this section blank. Any information included in this section will be redacted if not required by the advertisement.

